

PARK-AND-RIDE UTILIZATION REPORT

FOURTH QUARTER 2006

King County Department of Transportation Metro Transit Division Transit Route Facilities Group

January 2006



TABLE OF CONTENTS

1. Executive Summary

- A. Fourth Quarter Highlights
- B. Construction Updates
- C. System Information

2. Permanent Park-and-Ride Lots

- A. Capacity and Utilization
- B. High Utilization Lots

3. Leased Park-and-Ride Lots

- A. Capacity and Utilization
- B. High Utilization Lots

4. Fourth Quarter 2006/2005 Comparison

5. Monthly Park-and-Ride Lot Counts

- A. October
- B. November
- C. December

EXECUTIVE SUMMARY

A. Fourth Quarter 2006 Highlights

This report presents fourth quarter 2006 utilization information for the 126 park-and-ride lots currently operating within the King County Metro Transit (Metro) service area. These park-and-ride lots represent a total capacity of 23,377 parking spaces.

Utilization numbers recorded for fourth quarter 2006 show that the total number of vehicles using park-and-ride lots each weekday increased by 844, up 6 percent over fourth quarter 2005. Factors contributing to the increase in usage include:

- More available parking. One thousand nine hundred and ninety six parking spaces have been added to the inventory since fourth quarter 2005, enabling more commuters to use park-and-ride lots.
- Higher gasoline prices. The price for regular gasoline on the West Coast rose by 17 percent between December 2005 and December 2006.*

While the number of vehicles using park-and-ride lots increased, the percentage of utilization decreased by three percent during the same time period. This is mainly the result of the increase of 1,996 new parking spaces, nine percent of the total inventory. The largest capacity increases occurred with the openings of Metro's 1,000-space Issaquah Highlands Park-and-Ride garage and Sound Transit's 1,200-space Federal Way Transit Center parking garage. Both of these lots opened in February 2006.

Monthly park-and-ride vehicle counts are taken by Metro Service Quality Supervisors and Sound Transit security staff. These monthly counts are averaged to show quarterly utilization. Trends in park-and-ride use are monitored and used when planning for new lots and changes in transit service.

* Source: U.S. Energy Information Administration

B. Construction Updates

The Mercer Island and Issaquah park-and-ride lots remain closed for construction. Sound Transit is building park-and-ride garages in these lots. The Mercer Island Park-and-Ride Lot is expected to re-open in 2007 with a total of 450 spaces, an increase of 193 spaces or 43 percent. The Issaquah Park-and-Ride Lot will re-open as the Issaquah Transit Center in early 2008 with 800 parking spaces. This is an increase of 402 spaces or 50 percent.

New HOV ramps are under construction on I-405 at NE 128th street in the Totem Lake area. When completed, these ramps will provide improved access for buses, carpools and vanpools between the I-405 HOV lanes and the Kingsgate Park-and-Ride Lot. Transit service will exit directly from the I-405 HOV lanes, reducing the need to weave through traffic.

A project to increase layover space at the Bear Creek Park-and-Ride Lot has been completed. The number of general parking spaces was reduced by 24 to make room for the additional layover space. There are now 310 regular parking spaces and layover space for eight buses at this lot.

C. System Information

FOURTH QUARTER 2006

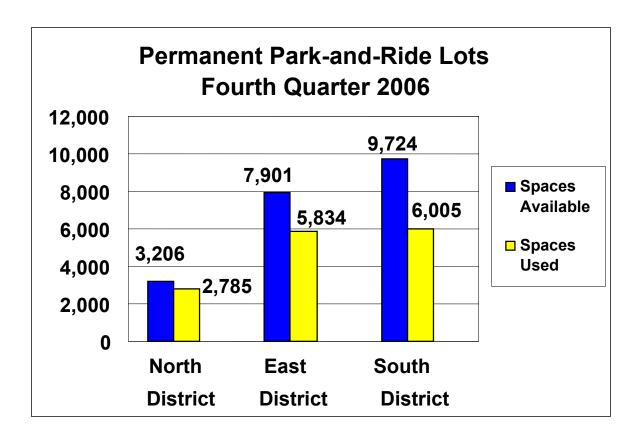
| Park-and-Ride Lots | Capacity | Used | Percentage |
|--------------------------|----------|--------|------------|
| Permanent Lots (63 lots) | 20,831 | 14,624 | 70% |
| Leased Lots (63 lots) | 2,546 | 1,309 | 51% |
| SYSTEM TOTALS (126 lots) | 23,377 | 15,933 | 68% |

PERMANENT PARK-AND-RIDE LOTS

During the fourth quarter of 2006, an average of 14,624 of the 20,831 available, permanent park-and-ride spaces were used on a daily basis. This is an increase of 915 vehicles, up seven percent over fourth quarter 2005. Permanent lots in each of the districts showed usage increases, the largest being a gain of 531 vehicles per day in the South District.

A. Capacity and Utilization

| FOURTH QUARTER 2006 | Capacity | Used | Percentage |
|--------------------------|----------|--------|------------|
| North District (14 lots) | 3,206 | 2,785 | 87% |
| East District (22 lots) | 7,901 | 5,834 | 74% |
| South District (27 lots) | 9,724 | 6,005 | 62% |
| TOTAL (63 lots) | 20,831 | 14,642 | 70% |



B. <u>High Utilization Permanent Lots</u>

Nearly half of the 63 permanent park-and-ride lots realized 80 percent or higher utilization rates during fourth quarter 2006. The tables below highlight these park-and-ride lots. Of these high utilization lots, thirteen permanent lots were filled to 100 percent capacity or above.

Permanent Lots with 80 Percent or Higher Utilization:

NORTH DISTRICT (9 lots)

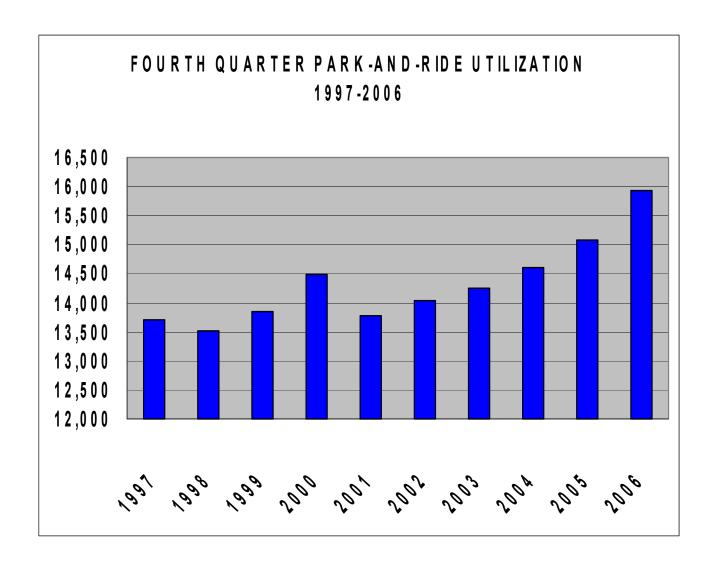
| \ , | |
|--|---|
| Lot 703 – I-5/NE 65 th St./Green Lake 91% | Lot 753 – Northgate Transit Center 100% |
| Lot 704 – Kenmore 97% | Lot 753.1 – Northgate TC Extension 100% |
| Lot 706 – North Seattle 101% | Lot 753.2 – Northgate TC Extension, |
| | Carpool 98% |
| Lot 744 – SW Spokane St. 95% | Lot 754 – Aurora Village TC 102% |
| Lot 749 – Spokane/Airport 81% | |

EAST DISTRICT (10 lots)

| Lot 701 – Bothell 100% | Lot 727 – South Bellevue 108% |
|--------------------------------------|---|
| Lot 702 – Brickyard Rd 107% | Lot 728 – South Kirkland 101% |
| Lot 712 – Bear Creek 101% | Lot 755 – Tibbetts Lot 94% |
| Lot 715 – Evergreen Point Bridge 89% | Lot 851 – Overlake TC at NE 40 th 106% |
| Lot 726 – Redmond 96% | Lot 852.2 – Issaquah Interim 82% |

SOUTH DISTRICT (12 lots)

| (12 1010) | |
|---|--|
| Lot 732 – Burien 92% | Lot 743 – South Renton 100% |
| Lot 735 – Kent/Des Moines 97% | Lot 745 – Star Lake 80% |
| Lot 736 – Maple Valley 81% | Lot 746 – Tukwila 100% |
| Lot 738 – Olson Place SW/Myers Way 104% | Lot 756 – Renton P&R 84% |
| Lot 739 – Peasley Canyon 84% | Lot 873 – Auburn Garage at Auburn |
| | Station 99% |
| Lot 741 – South Federal Way 87% | Lot 873.1 – Auburn Surface Lot at Auburn |
| | Station 98% |



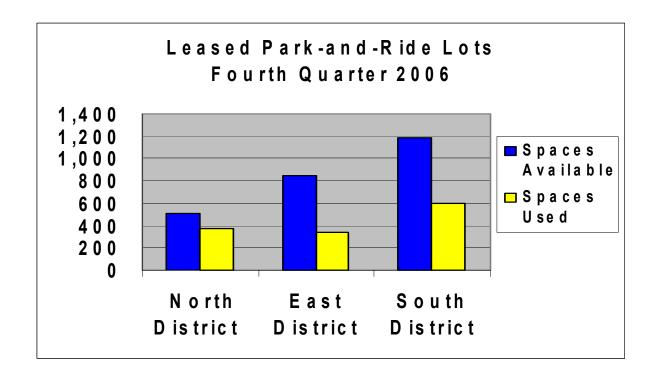
Please contact Robin Anderson at (206) 684-2094 or robin.anderson@metrokc.gov if you have questions or comments regarding the Park-and-Ride Utilization Report.

LEASED PARK-AND-RIDE LOTS

Park-and-ride lots leased from or donated by private property owners provide 2,546 parking spaces, 11 percent of the total park-and-ride capacity. Fourth quarter 2006 usage decreased by 71 vehicles or 5 percent compared to fourth quarter 2005. Use was down marginally in each of the districts. The largest drop was in the South District which was down by 35 vehicles. Many of these may have moved to spaces recently opened in permanent lots.

A. Capacity and Utilization

| 4 th Quarter 2006 | Capacity | Used | Percentage |
|------------------------------|----------|-------|------------|
| North District (11 lots) | 510 | 372 | 73% |
| East District (24 lots) | 851 | 342 | 40% |
| South District (28 lots) | 1,185 | 595 | 50% |
| Total - 63 lots | 2,546 | 1,309 | 51% |



B. High Utilization Leased Lots

Ten of the 63 leased park-and-ride lots realized 80 percent or higher utilization rates for the fourth quarter 2006. The tables below highlight these park-and-ride lots. Of the high utilization lots, three leased lots were filled to 100 percent capacity or above.

Leased lots with 80 percent or higher utilization:

NORTH DISTRICT (3 lots)

| 110111111111111111111111111111111111111 |
|--|
| Lot 557 – Kenmore Community Church 87% |
| Lot 566 – Shoreline United Methodist 82% |
| Lot 576 – Aurora Church of the Nazarene 117% |

EAST DISTRICT (2 lots)

| ======================================= |
|---|
| Lot 517 – Rose Hill Presbyterian 88% |
| Lot 901 – Initial Tropical Plants 87% |

SOUTH DISTRICT (5 lots)

| 300111 DISTRICT (3 1013) |
|--|
| Lot 533 – Fred Meyer, Renton 146% |
| Lot 542 – All Saints Lutheran Church 95% |
| Lot 578 – Sacred Heart of Enumclaw 97% |
| Lot 579 – Kennydale United Methodist 91% |
| Lot 746.1 – Tukwila-South Auxiliary 111% |

FOURTH QUARTER 2006/2005 COMPARISON

The following information shows the average number of vehicles using park-and-ride lots on a daily basis. Counts are performed once each month and averaged for the quarterly total.

Capacity for King County and State lots reflects spaces available; it does not include accessible spaces or spaces reserved for other uses. In Sound Transit lots the total number of spaces in each lot is included.

Also shown are the Lot Inventory Number, Lot Ownership (KC=King County, S=State, ST=Sound Transit) and alteration dates. These may reflect an expansion (E), restriping ®, or modification (M)-usually a change in capacity.

PERMANENT LOTS

| LOT# | NORTH DISTRICT | 2006 Fourth Quarter | | 2005 F | ourth Q | uarter | |
|-------|--|---------------------|-------|----------------|-----------------|-------------|----------------|
| | | Capacity | Used | <u>% Util.</u> | <u>Capacity</u> | <u>Used</u> | <u>% Util.</u> |
| 703 | 1-5/NE 65th St./Green Lake (S) 6601 8th Ave NE, Seattle 98115 79; 11/88 E, 5/81 E, 7/90 R, 7/94 E, 8/00 R | 411 | 376 | 91% | 411 | 379 | 92% |
| 704 | Kenmore (KC) 7346 NE Bothell Wy, Kenmore 98028 10/78, 1/05 E | 603 | 582 | 97% | 603 | 550 | 93% |
| 705 | North Jackson Park (S) 14711 5th Ave NE, Shoreline 98155 3/81 | 68 | 49 | 73% | 68 | 42 | 62% |
| 706 | North Seattle (S) 10001 1st Ave NE, Seattle 98133 9/82; 10/85 E, 8/86 R | 143 | 144 | 101% | 143 | 140 | 98% |
| 707 | Northgate P&R (KC) 11203 5th Ave NE, Seattle 98125 9/70; 8/86 R, 8/00 M, 11/02 R | 418 | 290 | 69% | 418 | 304 | 73% |
| 707.1 | Northgate North Garage (KC) 300 NE Northgate Way, Seattle 98125 11/00, 11/02 M | 63 | 14 | 23% | 63 | 21 | 33% |
| 709 | Shoreline (S) 18821 Aurora Ave N, Shoreline 98133 10/80; 8/98E | 384 | 256 | 67% | 384 | 270 | 70% |
| 710 | 5th Ave NE/NE 133rd St (S) 5th Ave NE & NE 133rd St, Seattle 98125 3/81 | 46 | 9 | 20% | 46 | 6 | 13% |
| 744 | SW Spokane St. (S) 3599 26th Ave SW, Seattle 98126 12/87; 8/00 M | 55 | 52 | 95% | 55 | 61 | 111% |
| 749 | Spokane/Airport (S) Spokane St & Airport Wy, Seattle 98134 | 25 | 20 | 81% | 25 | 17 | 68% |
| 753 | Northgate Transit Center (KC/S) 10200 1st Ave NE, Seattle 98125 6/92 | 296 | 296 | 100% | 296 | 296 | 100% |
| 753.1 | Northgate TC Extension (KC) 3rd Ave NE and NE 103rd St, Seattle 98125 6/02 | 417 | 417 | 100% | 417 | 417 | 100% |
| 753.2 | Northgate TC Extension, Carpool (KC) 3rd Ave NE and NE 103rd St, Seattle 98125 6/02 | 75 | 73 | 98% | 75 | 75 | 100% |
| 754 | Aurora Village Transit Center (KC) 1524 N 200th St, Shoreline 98133 9/94; 4/02 M | 202 | 207 | 102% | 202 | 189 | 94% |
| North | District Permanent Lot Totals | 3,206 | 2,785 | 87% | 3,206 | 2,767 | 86% |

| LOT# | EAST DISTRICT | 2006 Fourth Quarter | | 2005 F | ourth Q | uarter | |
|------|---|---------------------|-------------|----------------|----------|--------|----------------|
| | | <u>Capacity</u> | Used | <u>% Util.</u> | Capacity | Used | <u>% Util.</u> |
| 701 | Bothell (KC) 10303 Woodinville Dr., Bothell 98011 3/78; 8/79 E; 3/95 E | 220 | 219 | 100% | 220 | 215 | 98% |
| 702 | Brickyard Rd (KC/S) 15530 Juanita-Woodinville Wy NE, Bothell 98011 10/80 | 242 | 260 | 107% | 242 | 284 | 117% |
| 711 | Woodinville (S) 17800 140th Ave NE, Woodinville 98072 9/83 | 438 | 189 | 43% | 438 | 222 | 51% |
| 712 | Bear Creek (KC) 7760 178th Pl NE, Redmond 98052 2/89 | 310 | 314 | 101% | 334 | 255 | 76% |
| 713 | Eastgate (S) 14200 SE Eastgate Wy, Bellevue 98007 12/78; 8/82 E, 9/93 E, 12/99 R, 6/04 M (Garage and surface lot counts are combined) | 1614 | 1093 | 68% | 1614 | 931 | 58% |
| 715 | Evergreen Point Bridge (S) SR 520/76th Ave NE, Medina 98039 9/79; 6/86 E | 51 | 45 | 89% | 51 | 51 | 100% |
| 716 | Northeast 116th & I-405 (S) I-405/NE 116th St, Kirkland 98034 11/76; 12/00 | | Closed | | 24 | 3 | 13% |
| 717 | Houghton (S) 7024 116th Ave NE, Kirkland 98033 2/88 | 470 | 195 | 41% | 470 | 195 | 41% |
| 718 | Issaquah (S) 1050 17th Ave NW, Issaquah 98027 12/78; 6/86 R, 12/99 R | Clo | sed 6/3/20 | 06 | 398 | 433 | 109% |
| 719 | Kingsgate (S) 13001 116th Wy NE, Kirkland 98034 9/79; 1/82 E | 502 | 380 | 76% | 502 | 364 | 73% |
| 720 | SR 908/Kirkland Way (S) I-405/NE 85th St, Kirkland 98033 | 20 | 4 | 20% | 20 | 7 | 35% |
| 721 | Mercer Island (S) 7800 N Mercer Wy, Mercer Island 98040 7/89; 12/99 R | Clos | sed 3/19/20 | 006 | 257 | 258 | 100% |
| 722 | Newport Hills (S) 5115 113th Pl SE, Bellevue 98006 6/82 | 275 | 187 | 68% | 275 | 164 | 60% |
| 723 | Northup (S) NE Northup Wy/Lk Wash Blvd., Kirkland 98033 6/81 | | Closed | | 32 | 14 | 44% |
| 724 | Overlake (KC) 2650 152nd Ave NE, Redmond 98052 5/81;10/98M; 3/02M | 203 | 57 | 28% | 203 | 72 | 34% |
| 725 | Preston (S) 30303 SE High Point Wy, Preston 98027 3/89 | 53 | 36 | 68% | 53 | 50 | 94% |
| 726 | Redmond (KC) 8178 161st Ave NE, Redmond 98052 5/78; 8/81 E | 377 | 362 | 96% | 377 | 297 | 79% |
| 727 | South Bellevue (S) 2700 Bellevue Wy SE, Bellevue 98005 2/81; 10/92 E, 10/99 R | 519 | 558 | 108% | 519 | 553 | 107% |
| 728 | South Kirkland (KC) 10610 NE 38th Pl, Kirkland 98033 9/79 | 596 | 605 | 101% | 596 | 586 | 98% |

| LOT# | East District (continued) | 2006 I | Fourth Q | uarter | 2005 1 | Fourth Qu | arter |
|--------|---|-----------------|----------|---------|----------|-------------|----------------|
| | | Capacity | Used | % Util. | Capacity | <u>Used</u> | <u>% Util.</u> |
| 729 | Wilburton (S) 720 114th Ave SE, Bellevue 98005 2/81 | 186 | 129 | 70% | 186 | 85 | 46% |
| 731 | Duvall (KC) SR 203 & Woodinville/Duvall Rd, Duvall 98019 4/01 | 49 | 18 | 37% | 49 | 20 | 41% |
| 755 | Tibbetts Lot (KC) 1675 Newport Way NW, Issaquah 98027 5/99 | 170 | 160 | 94% | 170 | 162 | 95% |
| 759 | Issaquah Highlands (KC) 1755 Highlands Drive, Issaquah 98027 2/06 | 1001 | 648 | 65% | | Not Open | |
| 851 | Overlake TC at NE 40th (ST) 15590 NE 36 St, Redmond 98052 4/02; 5/03E (Actually 209 spaces, but 39 are usually occupied by Microsoft vans and van drivers' vehicles.) | 170 | 180 | 106% | 170 | 153 | 90% |
| 852.2 | Issaquah Interim (ST) 1740 NW Maple St, Issaquah 98027 5/06 | 170 | 139 | 82% | | Not Open | |
| 854 | South Sammamish (ST) 3015 - 228th Avenue SE, Sammamish 98074 3/06 | 265 | 56 | 21% | | Not Open | |
| 855 | Issaquah Highlands Interim (ST) 951 NE High Street, Issaquah 98029 9/03 | | Closed | | 94 | 94 | 100% |
| East D | istrict Permanent Lot Totals | 7,901 | 5,834 | 74% | 7,294 | 5,468 | 75% |

| LOT# | SOUTH DISTRICT | 2006 F | ourth Q | uarter | 2005 F | ourth Q | uarter |
|------|--|----------|-------------|----------------|----------|---------|----------------|
| | | Capacity | <u>Used</u> | <u>% Util.</u> | Capacity | Used | <u>% Util.</u> |
| 730 | Auburn (KC) 101 15th St NE, Auburn 98002 10/77 | 358 | 187 | 52% | 358 | 198 | 55% |
| 732 | Burien (KC) 14900 4th Ave SW, Burien 98166 4/78; 9/86 E | 385 | 354 | 92% | 385 | 351 | 91% |
| 733 | Federal Way/S. 320th Street (S) 32320 23rd Ave S, Federal Way 98003 11/79; 8/86 R | 877 | 541 | 62% | 877 | 940 | 107% |
| 734 | Kent/James Street (KC) 902 W James St, Kent 98032 10/78; 4/81 E | 713 | 125 | 18% | 713 | 126 | 18% |
| 735 | Kent/Des Moines (KC) 23405 Military Rd S, Kent 98198 2/80; 5/94 E | 370 | 359 | 97% | 370 | 360 | 97% |
| 736 | Maple Valley (S) 23033 Maple Valley Hwy, Maple Valley 98038 NA; 7/85 E | 122 | 99 | 81% | 122 | 86 | 70% |
| 737 | Ober Park** (KC) 17106 99th Ave SW, Vashon Island 98070 11/85 | 48 | 37 | 77% | 48 | 52 | 108% |
| 738 | Olson Place SW/Myers Way (KC) 9000 Olson Pl SW, Seattle 98106 9/79; 7/02 M; 5/03 M | 98 | 102 | 104% | 98 | 92 | 94% |
| 739 | Peasley Canyon Rd/West Valley Highway (S) Peasley Canyon Rd/West Valley Hwy, Auburn 98001 | 54 | 45 | 84% | 54 | 36 | 66% |
| 740 | Renton Highlands (S) 2516 NE 16th St, Renton 98056 4/87 | 146 | 111 | 76% | 146 | 98 | 67% |

| 741 South Federal Way (KC) 911 S 18th St, Federal Way 98003 687 742 Twin Lakes (S) 21st Ave SW & SW 344th St, Federal Way 98023 600 98 1696 600 103 17% 743 South Renton (S) 205 78 h St, Renton 98055 1280 785 85 h St, Renton 98055 1280 785 85 h St, Renton 98055 1280 785 85 h St, Renton 98032 2781 786 7 | LOT# | South District (continued) | 2006 F | ourth Q | uarter | 2005] | Fourth Qu | ıarter |
|--|-------|--|-----------------|---------|----------------|----------|-------------|----------------|
| 901 S 348th St, Federal Way 98003 6/87 742 Twin Lakes (S) 21st Ave SW & SW 344th St, Federal Way 98023 6/01 743 South Renton (S) 205 S 7th St, Renton 98055 12/80 745 Star Lake (S) 27015 Zeth Ave S, Kent 98032 2/81 746 Tukwila (KC) 13445 Interurban Ave S, Tukwila 98168 6/86, 1089 R 747 Valley Center** (KC) 2021 99th Ave SW (Vashon Island), KC 98070 11/85 748 Lake Meridian (KC) 2805 J32nd Ave SE, Kent 98031 4/94 751 SR 18/Auburn-Black Diamond Rod (S) 752 Tahlequah** (S) north of Tahlequah R (Vashon Island 98070 754 Renton P&R (KC) 292 Barnett Avenue South, Renton 98055 8/01 875 Redondo Heights P&R (KC) 27454 Pacific Highway South, Federal Way 98032 5/05 871.1 Tukwila Surface Lot at Tukwila 98188 3/01; 9/04M 872 Kent Garage at Kent Station (ST) 3/01 Railroad Avenue N, Kent 98032 3/02 3/02 3/03 Auburn Surface Lot at Kent 98032 3/02 3/03 Auburn Surface Lot at Kent 98032 3/02 3/03 Auburn Garage at Auburn Station (ST) 2/23 Barnett Avenue N, Kent 98032 3/02 3/03 Auburn Garage at Auburn Station (ST) 2/23 Ar St SW, Auburn 98001 1/02; 2/03M 873 Auburn Surface Lot at Auburn Station (ST) 2/23 Ar St SW, Auburn 98001 1/02; 2/03M 874 Federal Way 7C (ST) 3/12 C (2-2) Auburn Station (ST) 2/2 Auburn Surface Lot at Auburn Station (ST) 2/2 Auburn Surface Lot at Auburn Station (ST) 2/2 Auburn Surface Lot at Auburn Station (ST | | | <u>Capacity</u> | Used | <u>% Util.</u> | Capacity | <u>Used</u> | <u>% Util.</u> |
| 2 1st Ave SW & SW 344th St, Federal Way 98023 6/01 743 South Renton (S) 373 373 100% 205 S 7h St, Renton 98055 12780 745 Star Lake (S) 540 430 80% 540 409 76% 27015 26th Ave St, Kent 98032 2/81 746 Tukwila (KC) 13445 Interurban Ave S, Tukwila 98168 6/86, 1089 R 747 Valley Center** (KC) 55 3 55 41 75% 2022 199th Ave SW (Vashon Island), KC 98070 11/85 748 Lake Meridian (KC) 172 37 22% 172 48 28% 26805 132nd Ave SE, Kent 98031 4/94 751 SR 18/Auburn-Black Diamond Road (S) 26 5 18% 26 10 38% SR 18/Auburn-Black Diamond Rd, Auburn 98092 3/89 752 Tablequah** (S) 36 25 69% 36 50 139% north of Tablequah Rd, Vashon Island 98070 756 Renton P&R (KC) 27345 Hozifine Pacific Highway South, Federal Way 98032 5/05 871.1 Tukwila Surface Lot at Tukwila Station (ST) 7301 S 158th Street, Tukwila 98188 3/01; 904M 872 Kent Garage at Kent Station (ST) 301 Railroad Avenue N, Kent 98032 3/02; 3/04E 872.1 Kent Surface Lot at Tukwila Station (ST) 301 Railroad Avenue N, Kent 98032 3/02; 3/04E 872.1 Kent Surface Lot at Kent Station (ST) 227 174 77% 131 164 125% 3/02 3/37 S 158th Street, Tukwila 98188 3/01; 904M 873.1 Auburn Garage at Auburn Station (ST) 227 174 77% 131 164 125% 3/02 3/04 23 "A" St SW, Auburn 98001 1/02; 2/03M 873.1 Auburn Surface Lot at Auburn Station (ST) 23 "A" St SW, Auburn 98001 1/02; 2/03M 874 Federal Way *TC (ST) 3/1261 - 23/14 Nuburn Station (ST) 3/1261 - 23/14 Nuburn Surface Lot at Auburn Station (ST) 3/1261 - 23/14 Nuburn Surface Lot at Auburn Station (ST) 3/1261 - 23/14 Nuburn Surface Lot at Auburn Station (ST) 3/1261 - 23/14 Nuburn Surface Lot at Auburn Station (ST) 3/1261 - 23/14 Nuburn Surface Lot at Auburn Station (ST) 3/1261 - 23/14 Nuburn Surface Lot at Auburn Station (ST) 3/1261 - 23/14 Nuburn Surface Lot at Auburn Station (ST) 3/1261 - 23/14 Nuburn Surface Lot at Auburn Station (ST) 3/1261 - 23/14 Nuburn Surface Lot at Auburn Station (ST) 3/1261 - 23/14 Nuburn Surface Lot at Auburn Station (ST) 3/1261 - 23/14 Nuburn Surface Lot at Auburn Station (ST) 3/1261 - 23/14 Nuburn Surface Lot at Aubur | 741 | 901 S 348th St, Federal Way 98003 | 515 | 450 | 87% | 515 | 329 | 64% |
| 205 S 7th St, Renton 98055 12/80 745 Star Lake (S) 27015 26th Ave S, Kent 98032 2/81 746 Tukwila (KC) 13445 Interuban Ave S, Tukwila 98168 6/86, 10/89 R 747 Valley Center** (KC) 20221 99th Ave SW (Vashon Island), KC 98070 11/85 748 Lake Meridian (KC) 26805 132nd Ave SE, Kent 98031 4/94 751 SR 18/Auburn-Black Diamond Road (S) SR 18/Auburn-Station (ST) 301 Railroad Avenue N, Kent 98032 3/012, 3/04E 872. Kent Garage at Kent Station (ST) 301 Railroad Avenue N, Kent 98032 3/02, 3/02, 3/04E 873. Auburn Garage at Auburn Station (ST) 21 Auburn Station (ST) 31 Call Avenue N, Kent 98032 3/02, 3/02, 3/04E 873. Auburn Garage at Auburn Station (ST) 21 Auburn Station (ST) 31 Call Avenue N, Kent 98032 3/02, 3/02, 3/03 3/02, 3/03 3/02, 3/03 3/02, 3/03 3/03 3/03 3/03 3/03 3/03 3/03 3/03 | 742 | 21st Ave SW & SW 344th St, Federal Way 98023 | 600 | 98 | 16% | 600 | 103 | 17% |
| 27015 26th Äve S, Kent 98032 2/81 746 Tukwila (KC) 13445 Interurban Ave S, Tukwila 98168 6/86; 1089 R 747 Valley Center** (KC) 20221 99th Ave SW (Vashon Island), KC 98070 11/85 748 Lake Meridian (KC) 26805 132nd Ave SE, Kent 98031 4/94 751 SR 18/Auburn-Black Diamond Road (S) SR 18/Auburn South, Road 18/Auburn SR 18/Auburn Surface Lot at Tukwila Station (ST) SR 18/Auburn Garage at Kent Station (ST) SR 18/Auburn Garage at Kent Station (ST) SR 18/Auburn Garage at Kent Station (ST) SR 18/Auburn Garage at Auburn Station (ST) SR 18/Auburn Surface Lot at Auburn Stati | 743 | 205 S 7th St, Renton 98055 | 373 | 373 | 100% | 373 | 373 | 100% |
| 13445 Interurban Ave S, Tukwila 98168 6/86; 10/89 R 747 Valley Center** (KC) 20221 99th Ave SW (Vashon Island), KC 98070 11/85 748 Lake Meridian (KC) 172 37 22% 172 48 28% 26805 132nd Ave SW, Kent 98031 4/94 751 SR 18/Auburn-Black Diamond Road (S) SR 18/Auburn South, Renton 98092 SR 18/Auburn South, Renton 98093 SR 18/Auburn South, Renton 98055 SR 18/Auburn South, Renton 98055 SR 18/Auburn South, Renton 98083 SR 18/Auburn South, Renton 98083 SR 18/Auburn South, Renton 98083 SR 18/Auburn South, Rent 98032 SR 18/Auburn Surface Lot at Kent Station (ST) SR 18/Auburn Surface Lot at Kent Station (ST) SR 18/Auburn Surface Lot at Auburn Station (ST) SR 18/Auburn Surface Lot at | 745 | 27015 26th Ave S, Kent 98032 | 540 | 430 | 80% | 540 | 409 | 76% |
| 2022 J 99th Ave SW (Vashon Island), KC 98070 11/85 748 Lake Meridian (KC) 26805 I 32nd Ave SE, Kent 98031 4/94 751 SR 18/Auburn-Black Diamond Road (S) SR 18/Auburn-Black Diamond Rd, Auburn 98092 3/89 752 Tahlequah** (S) north of Tahlequah Rd, Vashon Island 98070 756 Renton P&R (KC) 232 Burnett Avenue South, Renton 98055 8/01 757 Redondo Heights P&R (KC) 27454 Pacific Highway South, Federal Way 98032 5/05 871.1 Tukwila Surface Lot at Tukwila Station (ST) 7301 S 158th Street, Tukwila 98188 3/01: 9/04M 872 Kent Garage at Kent Station (ST) 301 Railroad Avenue N, Kent 98032 3/02 873 Auburn Garage at Auburn Station (ST) 23 "A" St SW, Auburn 98001 1/02; 4/05 M 873 874 Federal Way TC (ST) 3 1261 - 23rd Avenue S, Federal Way 98003 2/06 South District Permanent Lot Totals 9,724 6,005 62% 8,489 5,474 64% | 746 | 13445 Interurban Ave S, Tukwila 98168 | 255 | 255 | 100% | 255 | 260 | 102% |
| 26805 132nd Ave SE, Kent 98031 4/94 751 SR 18/Auburn-Black Diamond Road (S) SR 18/Auburn-Black Diamond Rd, Auburn 98092 3/89 752 Tahlequah*s (S) north of Tahlequah Rd, Vashon Island 98070 756 Renton P&R (KC) 232 Burnett Avenue South, Renton 98055 8/01 757 Redondo Heights P&R (KC) 27454 Pacific Highway South, Federal Way 98032 5/05 871.1 Tukwila Surface Lot at Tukwila Station (ST) 7301 S 158th Street, Tukwila 98188 3/01; 9/04M 872 Kent Garage at Kent Station (ST) 301 Railroad Avenue N, Kent 98032 3/02; 3/04E 872.1 Kent Surface Lot at Kent Station (ST) 301 Railroad Avenue N, Kent 98032 3/02 873 Auburn Garage at Auburn Station (ST) 23 "A" S1SW, Auburn 98001 1/02; 4/05 M 873.1 Auburn Surface Lot at Auburn Station (ST) 23 "A" S1SW, Auburn 98001 1/02; 2/03 M 877 Federal Way TC (ST) 31261 - 23rd Avenue S, Federal Way 98003 2/06 South District Permanent Lot Totals 9,724 6,005 62% 8,489 5,474 64% | 747 | 20221 99th Ave SW (Vashon Island), KC 98070 | 55 | 3 | 5% | 55 | 41 | 75% |
| SR 18/Auburn-Black Diamond Rd, Auburn 98092 3/89 752 Tahlequah** (S) north of Tahlequah Rd, Vashon Island 98070 36 25 69% 36 50 139% north of Tahlequah Rd, Vashon Island 98070 150 126 84% 150 133 89% 232 Burnett Avenue South, Renton 98055 8/01 757 Redondo Heights P&R (KC) 697 43 6% 697 50 7% 27454 Pacific Highway South, Federal Way 98032 5/05 871.1 Tukwila Surface Lot at Tukwila Station (ST) 219 138 63% 219 97 44% 3/01; 9/04M 872 Kent Garage at Kent Station (ST) 874 623 71% 873 451 52% 3/02; 3/04E 872.1 Kent Surface Lot at Kent Station (ST) 227 174 77% 131 164 125% 3/02; 3/04E 873.1 Auburn Garage at Auburn Station (ST) 500 496 99% 569 511 90% 23 "A" St SW, Auburn 98001 1/02; 4/05 M 873 Laburn Surface Lot at Auburn Station (ST) 114 112 98% 107 106 99% 23 "A" St SW, Auburn 98001 1/02; 2/03M 877 Federal Way 7C (ST) 1200 657 55% Not Open 31261 - 23rd Avenue S, Federal Way 98003 2/06 8489 5,474 64% | 748 | 26805 132nd Ave SE, Kent 98031 | 172 | 37 | 22% | 172 | 48 | 28% |
| north of Tahlequah Rd, Vashon Island 98070 | 751 | SR 18/Auburn-Black Diamond Rd, Auburn 98092 | 26 | 5 | 18% | 26 | 10 | 38% |
| 232 Burnett Avenue South, Renton 98055 8/01 757 Redondo Heights P&R (KC) 27454 Pacific Highway South, Federal Way 98032 5/05 871.1 Tukwila Surface Lot at Tukwila Station (ST) 7301 S 158th Street, Tukwila 98188 3/01; 9/04M 872 Kent Garage at Kent Station (ST) 301 Railroad Avenue N, Kent 98032 3/02; 3/04E 872.1 Kent Surface Lot at Kent Station (ST) 301 Railroad Avenue N, Kent 98032 3/02 3/02 873 Auburn Garage at Auburn Station (ST) 227 174 77% 131 164 125% 301 Railroad Avenue N, Kent 98032 3/02 873 Auburn Garage at Auburn Station (ST) 23 "A" St SW, Auburn 98001 1/02; 4/05 M 873.1 Auburn Surface Lot at Auburn Station (ST) 23 "A" St SW, Auburn 98001 1/02; 2/03M 877 Federal Way TC (ST) 31261 - 23rd Avenue S, Federal Way 98003 2/06 South District Permanent Lot Totals 9,724 6,005 62% 8,489 5,474 64% | 752 | | 36 | 25 | 69% | 36 | 50 | 139% |
| 27454 Pacific Highway South, Federal Way 98032 5/05 871.1 Tukwila Surface Lot at Tukwila Station (ST) 219 138 63% 219 97 44% 7301 S 158th Street, Tukwila 98188 3/01; 9/04M 872 Kent Garage at Kent Station (ST) 874 623 71% 873 451 52% 301 Railroad Avenue N, Kent 98032 3/02; 3/04E 872.1 Kent Surface Lot at Kent Station (ST) 227 174 77% 131 164 125% 301 Railroad Avenue N, Kent 98032 3/02 873 Auburn Garage at Auburn Station (ST) 500 496 99% 569 511 90% 23 "A" St SW, Auburn 98001 1/02; 4/05 M 873.1 Auburn Surface Lot at Auburn Station (ST) 14 112 98% 107 106 99% 23 "A" St SW, Auburn 98001 1/02; 2/03M 876 Federal Way TC (ST) 1200 657 55% Not Open 31261 - 23rd Avenue S, Federal Way 98003 2/06 South District Permanent Lot Totals 9,724 6,005 62% 8,489 5,474 64% | 756 | 232 Burnett Avenue South, Renton 98055 | 150 | 126 | 84% | 150 | 133 | 89% |
| 7301 S 158th Street, Tukwila 98188 3/01; 9/04M 872 Kent Garage at Kent Station (ST) 301 Railroad Avenue N, Kent 98032 3/02; 3/04E 872.1 Kent Surface Lot at Kent Station (ST) 301 Railroad Avenue N, Kent 98032 3/02 873 Auburn Garage at Auburn Station (ST) 23 "A" St SW, Auburn 98001 1/02; 4/05 M 873.1 Auburn Surface Lot at Auburn Station (ST) 23 "A" St SW, Auburn 98001 1/02; 2/03M 877 Federal Way TC (ST) 31261 - 23rd Avenue S, Federal Way 98003 2/06 South District Permanent Lot Totals 9,724 6,005 62% 8,489 5,474 64% | 757 | 27454 Pacific Highway South, Federal Way 98032 | 697 | 43 | 6% | 697 | 50 | 7% |
| 301 Railroad Avenue N, Kent 98032 3/02; 3/04E 872.1 Kent Surface Lot at Kent Station (ST) 301 Railroad Avenue N, Kent 98032 3/02 873 Auburn Garage at Auburn Station (ST) 23 "A" St SW, Auburn 98001 1/02; 4/05 M 873.1 Auburn Surface Lot at Auburn Station (ST) 23 "A" St SW, Auburn 98001 1/02; 2/03M 877 Federal Way TC (ST) 31261 - 23rd Avenue S, Federal Way 98003 2/06 South District Permanent Lot Totals 9,724 6,005 62% 8,489 5,474 64% | 871.1 | 7301 S 158th Street, Tukwila 98188 | 219 | 138 | 63% | 219 | 97 | 44% |
| 301 Railroad Avenue N, Kent 98032 3/02 873 Auburn Garage at Auburn Station (ST) 23 "A" St SW, Auburn 98001 1/02; 4/05 M 873.1 Auburn Surface Lot at Auburn Station (ST) 23 "A" St SW, Auburn 98001 1/02; 2/03M 877 Federal Way TC (ST) 31261 - 23rd Avenue S, Federal Way 98003 2/06 South District Permanent Lot Totals 9,724 6,005 62% 8,489 5,474 64% | 872 | 301 Railroad Avenue N, Kent 98032 | 874 | 623 | 71% | 873 | 451 | 52% |
| 23 "A" St SW, Auburn 98001 1/02; 4/05 M 873.1 Auburn Surface Lot at Auburn Station (ST) 23 "A" St SW, Auburn 98001 1/02; 2/03M 877 Federal Way TC (ST) 31261 - 23rd Avenue S, Federal Way 98003 2/06 South District Permanent Lot Totals 9,724 6,005 62% 8,489 5,474 64% | 872.1 | 301 Railroad Avenue N, Kent 98032 | 227 | 174 | 77% | 131 | 164 | 125% |
| 23 "A" St SW, Auburn 98001 1/02; 2/03M 877 Federal Way TC (ST) 31261 - 23rd Avenue S, Federal Way 98003 2/06 South District Permanent Lot Totals 9,724 6,005 62% 8,489 5,474 64% | 873 | 23 "A" St SW, Auburn 98001 | 500 | 496 | 99% | 569 | 511 | 90% |
| 31261 - 23rd Avenue S, Federal Way 98003 2/06 South District Permanent Lot Totals 9,724 6,005 62% 8,489 5,474 64% | 873.1 | 23 "A" St SW, Auburn 98001 | 114 | 112 | 98% | 107 | 106 | 99% |
| | 877 | 31261 - 23rd Avenue S, Federal Way 98003 | 1200 | 657 | 55% | | Not Open | |
| | South | District Permanent Lot Totals | 9,724 | 6,005 | 62% | 8,489 | 5,474 | 64% |
| IPERMANENT LOT TOTALS 20.831 14.624 70% ■ 18.989 13.709 72% | PERM | ANENT LOT TOTALS | 20,831 | 14,624 | 70% | 18,989 | 13,709 | 72% |

LEASED LOTS

The following information shows the average number of vehicles using park-and-ride lots per day. Counts are performed once each month and averaged for the quarterly total.

Also shown are the lot inventory number, opening date and alteration dates.

Alteration dates may reflect an expansion (E), reduction (R) or modification (M)-usually a change in capacity.

| LOT# | NORTH DISTRICT | 2006 F | ourth Q | uarter | 2005 F | ourth Q | uarter |
|-------|---|-----------------|-------------|----------------|----------|-------------|----------------|
| | | <u>Capacity</u> | <u>Used</u> | <u>% Util.</u> | Capacity | <u>Used</u> | <u>% Util.</u> |
| 501 | Bethany Bible Church 6214 Bothell Way NE, Kenmore 98028 11/94; 10/04 M | 75 | 58 | 77% | 75 | 58 | 77% |
| 502 | Bethel Lutheran Church 17418 8th Ave NE, Shoreline 98155 1/95; 1/04 M | 40 | 26 | 65% | 40 | 28 | 70% |
| 503 | Calvary Christian Assembly Church 6810 8th Ave NE, Seattle 98155 11/96; 2/99 M; 11/02 M; 11/05 M | 125 | 78 | 62% | 125 | 100 | 92% |
| 504 | Korean Zion Presbyterian Church 17920 Meridian Ave N, Shoreline 98155 7/97; 10/01 M | 25 | 12 | 49% | 25 | 17 | 68% |
| 505 | Our Savior Lutheran Church 12509 27th NE, Seattle 98125 5/81 | 21 | 12 | 59% | 21 | 8 | 38% |
| 544 | Prince of Peace Lutheran Church 14514 - 20th Ave NE, Shoreline 98155 6/98 | 40 | 9 | 22% | 40 | 9 | 23% |
| 553 | Sonrise Evangelical Free Church 610 SW Roxbury St, Seattle 98108 11/04 | 10 | 1 | 10% | 10 | 0 | 0% |
| 557 | Kenmore Community Church 7504 NE Bothell Wy, Kenmore 98028 6/04 | 15 | 13 | 87% | 15 | 15 | 100% |
| 562 | Holy Family Church 9641 20th Ave SW, Seattle 98106 4/90; 1/04 M | 23 | 11 | 48% | 23 | 6 | 26% |
| 566 | Shoreline United Methodist Church NE 14511 25th Ave NE, Shoreline 98155 11/89 | 20 | 16 | 82% | 20 | 11 | 55% |
| 576 | Aurora Church of the Nazarene 1900 N 175th Street, Shoreline 98133 1/95; 12/04 M | 116 | 136 | 117% | 116 | 126 | 109% |
| North | District Leased Lot Totals | 510 | 372 | 73% | 510 | 378 | 77% |

| LOT# | EAST DISTRICT | 2006 F | ourth Q | uarter | 2005 F | ourth Qı | uarter |
|------|--|-----------------|-------------|----------------|-----------------|----------|----------------|
| | | Capacity | <u>Used</u> | <u>% Util.</u> | Capacity | Used | <u>% Util.</u> |
| 508 | Grace Lutheran Church 9625 NE 8th Street, Bellevue 98009 10/78; 11/98 M, 8/00 M | 50 | 38 | 76% | 50 | 40 | 80% |
| 509 | Holy Spirit Lutheran Church 10021 NE 124th St, Kirkland 98034 5/85 | 25 | 7 | 29% | 25 | 10 | 40% |
| 510 | Klahanie #1 SE Klahanie Blvd & 244th Pl SE, Issaquah 98027 10/85 | 30 | 6 | 20% | 30 | 8 | 27% |
| 511 | Mercer Island Presbyterian Church 3605 84th Ave SE, Mercer Island 98040 11/80 | 30 | 7 | 22% | 30 | 16 | 53% |

| LOT# | East District (continued) | 2006 F | ourth Q | uarter | 2005 F | ourth Q | uarter |
|------|--|-----------------|-------------|----------------|-----------------|---------|----------------|
| | | <u>Capacity</u> | <u>Used</u> | <u>% Util.</u> | Capacity | Used | <u>% Util.</u> |
| 512 | Mercer Island United Methodist Church 7070 SE 24th St, Mercer Island 98040 3/81; 10/01 M | 18 | 5 | 28% | 18 | 8 | 44% |
| 513 | Newport Hills Community Church 5833 119th Ave SE, Bellevue 98006 10/79; 11/98 M, 11/99 M; 1/04 M | 37 | 24 | 65% | 37 | 10 | 27% |
| 514 | Newport Covenant Church 12800 SE Coal Creek Pkwy, Bellevue 98006 6/81 | 75 | 22 | 29% | 75 | 29 | 39% |
| 515 | Klahanie #3 Klahanie Dr SE & SE 40th St, Issaquah 98045 10/85 | 30 | 4 | 12% | 30 | 6 | 20% |
| 516 | South Mercer Center, LLC @ Mercer Island QFC 84 Ave SE & SE 68th St, Mercer Island 98040 9/85 | 21 | 6 | 26% | 21 | 5 | 24% |
| 517 | Rose Hill Presbyterian Church 12202 NE 90th St, Kirkland 98033 11/81 | 40 | 35 | 88% | 40 | 33 | 83% |
| 519 | St Luke's Lutheran Church - Bellevue 3030 104th Avenue NE, Bellevue 98004 10/80 | 30 | 5 | 16% | 30 | 10 | 33% |
| 520 | St Thomas Episcopal Church 8329 NE 12th St, Bellevue 98004 10/78 | 52 | 19 | 36% | 52 | 30 | 58% |
| 538 | Bellevue Christian Reformed Church 1221 - 148th NE, Bellevue 98007 5/97 | 20 | 8 | 38% | 20 | 8 | 40% |
| 539 | St Andrew's Lutheran Church 2650 - 148th Ave SE, Bellevue 98007 9/97 | 20 | 3 | 15% | 20 | 10 | 50% |
| 540 | Tibbetts Valley Park 965 - 12th Ave NW, Issaquah 98027 10/97; 5/00 E; 2/06 M* | 27 | 21 | 76% | 94 | 88 | 94% |
| 551 | Eastgate Congregational Church 15318 SE Newport Way, Bellevue 98006 5/04 | 20 | 13 | 65% | 20 | 11 | 55% |
| 559 | Woodinville Unitarian Universalist Church 19020 Woodinville/Duvall Rd, Woodinville 98072 4/05 | 30 | 0 | 0% | 30 | 2 | 7% |
| 560 | Cottage Lake Assembly of God 15737 Avondale Road, Woodinville 98072 3/05; 1/06M | 20 | 9 | 47% | 10 | 6 | 60% |
| 575 | St Margaret's Episcopal 4228 Factoria Blvd SE, Bellevue 98006 7/94 | 64 | 21 | 33% | 64 | 13 | 20% |
| 584 | Bellevue Foursquare Church 2015 Richards Rd, Bellevue 98005 6/95; 10/04 M | 35 | 4 | 10% | 35 | 5 | 14% |
| 585 | Lake Washington Christian Church 13225 116th Ave NE, Kirkland 98034 9/95 | 27 | 3 | 12% | 27 | 1 | 4% |
| 588 | Sammamish Hills Lutheran Church 22818 SE 8th St, Sammamish 98074 1/96; 1/02 M; 1/04 M | 54 | 41 | 76% | 54 | 23 | 43% |

| LOT# | East District (continued) | 2006 F | ourth Q | uarter | 2005 1 | Fourth Qu | arter |
|--------|---|-----------------|---------|---------|----------|-----------|----------------|
| | | Capacity | Used | % Util. | Capacity | Used | <u>% Util.</u> |
| 901 | Initial Tropical Plants 2441 76th Ave SE, Mercer Island 98040 2/06 | 41 | 36 | 87% | | Not Open | |
| 902 | First Church of Christ Science 8685 SE 47th St, Mercer Island 98040 2/06 | 55 | 5 | 9% | | Not Open | |
| East D | istrict Leased Lot Totals | 851 | 342 | 40% | 812 | 372 | 46% |

| LOT# | SOUTH DISTRICT | 2006 F | ourth Q | uarter | 2005 F | ourth Q | uarter |
|------|--|-----------------|-------------|----------------|-----------------|---------|----------------|
| | | <u>Capacity</u> | <u>Used</u> | <u>% Util.</u> | Capacity | Used | <u>% Util.</u> |
| 521 | Kent Covenant Church 12010 SE 240th St, Kent 98031 10/96 | 20 | 3 | 13% | 20 | 3 | 15% |
| 523 | Farmer's Park SE 436th St & 228th Ave SE, Enumclaw 98022 4/82 | 25 | 4 | 17% | 25 | 4 | 16% |
| 524 | Renton First Baptist Church 255 Hardie Ave SW, Renton 98055 4/80 | 96 | 62 | 65% | 96 | 68 | 71% |
| 527 | Kent United Methodist Church 11010 SE 248th St, Kent 98031 6/80; 1/04 M | 23 | 6 | 28% | 23 | 4 | 17% |
| 528 | Valley View Christian Church 25605 124th Ave SE, Kent 98031 1/88; 1/04 M | 20 | 0 | 0% | 20 | 0 | 0% |
| 530 | Nativity Lutheran Church 17707 140th Ave SE, Renton 98058 8/81; 5/99 M | 49 | 33 | 68% | 49 | 37 | 76% |
| 531 | Our Saviour's Baptist Church 701 S 320th St, Federal Way 98003 11/85; 1/04 M | 24 | 9 | 38% | 24 | 10 | 42% |
| 533 | Fred Meyer, Renton 365 Renton Center Way SW, Renton 98056 10/96 | 21 | 31 | 146% | 21 | 30 | 143% |
| 536 | New Life Church @ Renton 15711 152nd Ave SE, Renton 98059 6/96 | 25 | 17 | 68% | 25 | 13 | 52% |
| 541 | Sunrise United Methodist Church 150 S 356th St, Federal Way 98003 4/98 | 25 | 1 | 5% | 25 | 1 | 4% |
| 542 | All Saints Lutheran Church 27225 Military Road S, Auburn 98001 6/98 | 75 | 71 | 95% | 75 | 68 | 91% |
| 543 | St Columba's Episcopal Church 26715 Military Road S, Kent 98032 6/98 | 15 | 2 | 11% | 15 | 2 | 13% |
| 547 | St Luke's Lutheran Church - Federal Way 515 S 312th St, Federal Way 98003 7/98 | 20 | 0 | 0% | 20 | 2 | 10% |
| 550 | Beverly Park First Baptist Church 11659 1st Avenue South, Seattle 98168 7/02 | 12 | 0 | 0% | 12 | 0 | 0% |

| LOT# | South District (continued) | 2006 F | ourth Q | uarter | 2005 F | ourth Q | ıarter |
|-------|---|-----------------|-------------|----------------|----------|----------|--------------|
| | | <u>Capacity</u> | Used | <u>% Util.</u> | Capacity | Used | % Util. |
| 558 | Renton Boeing Lot 10 N 8th St & Park Ave N, Renton 98055 6/04 | Clos | sed 7/15/20 | 006 | 150 | 150 | 100% |
| 563 | Renton Boeing Lot 12 N 6th St & Park Ave N, Renton 98055 7/06 | 225 | 63 | 28% | | Not Open | |
| 569 | Renton City Municipal Garage 655 S 2nd St, Renton 98055 6/04 | 200 | 126 | 63% | 200 | 94 | 47% |
| 570 | Fairwood Assembly of God 13120 SE 192nd St, Renton 98058 3/93; 1/04 M | 25 | 7 | 29% | 25 | 8 | 32% |
| 577 | The Church by the Side of the Road 3455 S 148th St, Seattle 98168 1/95; 1/04 M | 28 | 4 | 15% | 28 | 6 | 21% |
| 578 | Sacred Heart Church of Enumclaw 1614 Farrelly St, Enumclaw 98022 12/94 | 25 | 24 | 97% | 25 | 13 | 52% |
| 579 | Kennydale United Methodist 3005 Park Avenue North, Renton 98056 4/95; 7/01 M | 50 | 45 | 91% | 50 | 29 | 58% |
| 581 | Normandy Park Congregational 19247 - 1st Avenue South, Normandy Park 98166 6/95; 1/04 M | 10 | 2 | 17% | 10 | 1 | 10% |
| 583 | Cornerstone United Methodist Church 20730 SE 272nd Street, Covington 98042 2/06 | 20 | 3 | 13% | | Not Open | |
| 589 | Vashon Episcopal Church of the Holy Spirit** 15420 Vashon Highway SW, Vashon 98070 3/97 | 23 | 15 | 65% | 23 | 12 | 52% |
| 590 | Black Diamond Masonic Temple 32523 - 3rd Ave, Black Diamond 98010 7/97; 10/01 M | 30 | 15 | 50% | 30 | 17 | 57% |
| 591 | Community Bible Fellowship 11227 Renton Avenue South, Seattle 98178 4/03 | 29 | 3 | 9% | 29 | 5 | 17% |
| 596 | East Hill Friends Church 22600 - 116th Ave SE, Kent 98031 8/06 | 20 | 0 | 2% | | Not Open | |
| 737.1 | Ober Park Annex (Vashon Parks Department)** 17130 Vashon Hwy SW, Vashon 98070 1/98 | 9 | 4 | 44% | 9 | 9 | 100% |
| 746.1 | Tukwila Interurban Investment - (South Auxiliary) 13445 Interurban Ave S, Tukwila 98188 3/93 | 41 | 45 | 111% | 41 | 44 | 107% |
| South | District Leased Lot Totals | 1,185 | 595 | 50% | 1,070 | 630 | 59% |
| TEAC | ED LOT CUCTEM TOTAL C | 2.546 | 1 200 | E10/ | 2 202 | 1 200 | 500 / |
| LEAS | ED LOT SYSTEM TOTALS | 2,546 | 1,309 | 51% | 2,392 | 1,380 | 58% |

COMBINED PERMANENT/LEASED LOT PARK-AND-RIDE SYSTEM TOTALS:

23,377 15,933 68% 21,381 15,089 71%

Counts are recorded monthly, and the three months are averaged to determine P&R lot usage for the quarter.

NA - Counts not available

** - Lot counted once quarterly

(KC) - King County owned lot

(S) - State owned lot

(ST) - Sound Transit owned lot

Alteration date may reflect an expansion (E), restriping ®, or modification (M)-usually a change in capacity

| Lot Ni | ımber, Park-and-Ride Name, Spaces Available (| does not ir | nclude | | | | | | - |
|--------------|--|---------------|------------|-------------|--------------|---|-----------|-----------|-------------|
| ccess | ble spaces or spaces reverved for other uses), S | paces Used | l, Percent | | | | | | |
| The fo | pllowing information is the result of a once-mon | thly comp | lation of | data, not a | monthly | averag | | | |
| LOT | PERMANENT LOTS | Spaces | Count | % Used | LOT | LEASED LOTS | Spaces | Count | 9/ IIe |
| LOI | NORTH DISTRICT | Spaces | Count | 70 USEU | LOI | NORTH DISTRICT | Spaces | Count | 70 US |
| 703 | I-5/NE 65th Street/Green Lake - 1/79 | 411 | 378 | 92% | 501 | Bethany Bible Church - 11/94 | 75 | 62 | 83% |
| 704 | Kenmore - 10/78 | 603 | 552 | 92% | 502 | Bethel Lutheran Church - 1/95 | 40 | 28 | 70% |
| 705 | North Jackson Park - 3/81 | 68 | 58 | 85% | 503 | Calvary Christian Assembly Church - 11/96 | 125 | 74 | 59% |
| 706 707 | North Seattle - 9/82 Northgate P&R - 9/70 | 143 418 | 145 296 | 101% 71% | 504 505 | Korean Zion Presbyterian Church - 7/91 Our Savior Lutheran Church (Seattle) - 5/81 | 25 21 | 11 10 | 44% |
| 707.1 | Northgate North Garage - 10/00 | 63 | 15 | 24% | 544 | Prince of Peace Lutheran Church - 6/98 | 40 | 8 | 20% |
| 709 | Shoreline - 10/80 | 384 | 242 | 63% | 553 | Sonrise Evangelical Free Church - 11/0 ² | 10 | 0 | 0% |
| 710 | 5th Ave NE/NE 133rd St - 3/81 | 46 | 10 | 22% | 557 | Kenmore Community Church - 6/04 | 15 | 12 | 80% |
| 744 | SW Spokane Street - 12/87 | 55 | 56 | 102% | 562 | Holy Family Church - 4/90 | 23 | 7 | 30% |
| 749 753 | Spokane/Airport Northgate Transit Center - 6/92 | 25 296 | 18 296 | 72% 100% | 566 576 | Shoreline United Methodist Church - 11/8! Aurora Church of the Nazarene - 1/95 | 20 116 | 14 136 | 70% 117% |
| 753.1 | Northgate Transit Center - 6/92 Northgate Transit Center Extension - 6/02 | 417 | 417 | 100% | 370 | Autora Church of the Nazarene - 1/93 | 110 | 130 | 11/7 |
| | Northgate TC Extension, Carpool - 6/02 | 75 | 75 | 100% | | | | | |
| 754 | Aurora Village Transit Center - 9/94 | 202 | 204 | 101% | | | | | |
| 701 | EAST DISTRICT | 220 | | 1000/ | 500 | EAST DISTRICT | 50 | 20 | 7.00 |
| 701 702 | Bothell - 3/78 Brickyard Road - 10/80 | 220 242 | 221 273 | 100% | 508 509 | Grace Lutheran Church - 10/78 Holy Spirit Lutheran Church - 5/85 | 50 25 | 38 11 | 76% 44% |
| 711 | Woodinville - 9/83 | 438 | 167 | 38% | 510 | Klahanie #1 - 10/85 | 30 | 7 | 23% |
| 712 | Bear Creek - 2/89 | 310 | 323 | 104% | 511 | Mercer Island Presbyterian Church - 11/8(| 30 | 7 | 23% |
| 713 | Eastgate - 12/78 | 1614 | 1087 | 67% | 512 | Mercer Island United Methodist Church - 3/8 | 18 | 6 | 33% |
| 715 | Evergreen Point Bridge - 11/81 | 51 | 46 | 90% | 513 | Newport Hills Community Church - 10/79 | 37 | 27 | 73% |
| 717 | Houghton - 2/88 | 470 | 183 | 39% | 514 | Newport Covenant Church - 6/81 Klahanie #3 - 10/85 | 75 30 | 19 4 | 25% 13% |
| 718 719 | Issaquah - 12/78 Kingsgate - 9/79 | Closed 502 | 386 | 77% | 515 516 | Mercer Island QFC Village - 9/85 | 21 | 6 | 29% |
| 720 | SR 908/Kirkland Way | 20 | 4 | 20% | 517 | Rose Hill Presbyterian Church - 11/81 | 40 | 37 | 93% |
| 721 | Mercer Island - 7/89 | Closed | - | 20,0 | 519 | St. Luke's Lutheran Church (Bellevue) - 10/80 | 30 | 4 | 13% |
| 722 | Newport Hills - 2/82 | 275 | 198 | 72% | 520 | St. Thomas Episcopal Church - 10/78 | 52 | 15 | 29% |
| 724 | Overlake - 5/81 | 203 | 45 | 22% | 538 | Bellevue Christian Reformed Church - 5/9'. | 20 | 12 | 60% |
| 725 | Preston - 3/89 | 53 377 | 44 383 | 83% 102% | 539 | St. Andrew's Lutheran Church - 9/97 | 20 27 | 2 23 | 10% |
| 726 727 | Redmond - 5/78 South Bellevue - 2/81 | 519 | 569 | 1102% | 540 551 | Tibbetts Valley Park - 10/97 Eastgate Congregational Church - 5/04 | 20 | 13 | 85% 65% |
| 728 | South Kirkland - 9/79 | 596 | 554 | 93% | 559 | Woodinville Unitarian Universalist Church - 3 | 30 | 0 | 0% |
| 729 | Wilburton - 2/81 | 186 | 125 | 67% | 560 | Cottage Lake Assembly of God - 3/0: | 20 | 12 | 60% |
| 731 | Duvall - 4/01 | 49 | 27 | 55% | 575 | St. Margaret's Episcopal - 7/94 | 64 | 17 | 27% |
| 755 | Tibbetts Lot | 170 | 162 | 95% | 584 | Bellevue Foursquare Church - 6/95 | 35 | 2 | 6% |
| 759 | Issaquah Highlands - 2/06 | 1001 | 648 180 | 65% | 585 | Lake Washington Christian Church - 9/95 | 27 | 0 43 | 0% 80% |
| 851 852.2 | Overlake TC at NE 40th - 4/02 Issaquah Interim - 6/06 | 170 170 | 142 | 106% 84% | 588 901 | Sammamish Hills Lutheran Church - 1/96 Initial Tropical Plants - 2/06 | 54 41 | 36 | 88% |
| 854 | South Sammamish - 3/06 | 265 | 54 | 20% | 902 | First Church of Christ Science - 2/06 | 55 | 2 | 4% |
| | SOUTH DISTRICT | • | , | | | SOUTH DISTRICT | | | |
| 730 | Auburn - 10/77 | 358 | 202 | 56% | 521 | Kent Covenant Church - 10/96 | 20 | 4 | 20% |
| 732 | Burien - 4/78 | 385 | 358 | 93% | 523 | Farmer's Park - 4/82 | 25 | 0 | 0% |
| 733 734 | Federal Way/S. 320th St - 11/79 Kent/James St - 10/77 | 877 713 | 526 142 | 60% 20% | 524 527 | Renton First Baptist Church - 4/8(Kent United Methodist Church - 6/8(| 96 23 | 61 0 | 64% 0% |
| 735 | Kent/Des Moines - 2/80 | 370 | 387 | 105% | 528 | Valley View Christian Church - 1/88 | 20 | 0 | 0% |
| 736 | Maple Valley - 9/82 | 122 | 101 | 83% | 530 | Nativity Lutheran Church - 8/81 | 49 | 33 | 67% |
| 737 | Ober Park - 11/85** | 48 | NA | | 531 | Our Saviour's Baptist Church - 11/85 | 24 | 7 | 29% |
| 738 | Olson/Myers - 9/79 | 98 | 99 | 101% | 533 | Renton Fred Meyer - 10/96 | 21 | 32 | 1529 |
| 739 | Peasley Canyon Road/W. Valley Hwy | 54 | 43 | 80% | 536 | New Life Church @ Renton - 6/96 | 25 | 16 | 64% |
| 740 741 | Renton Highlands - 4/87 South Federal Way - 6/87 | 146 515 | 87 433 | 60% 84% | 541 542 | Sunrise United Methodist Church - 4/98 All Saints Lutheran Church - 6/98 | 25 75 | 73 | 4% 97% |
| 741 | Twin Lakes - 6/01 | 600 | 91 | 15% | 543 | St. Columba's Episcopal Church - 6/98 | 15 | 2 | 13% |
| 743 | South Renton - 12/80 | 373 | 373 | 100% | 547 | St. Luke's Lutheran Church (Fed Way) -7/98 | 20 | 0 | 0% |
| 745 | Star Lake - 2/81 | 540 | 426 | 79% | 550 | Beverly Park First Baptist Church - 7/02 | 12 | 0 | 0% |
| 746 | Tukwila - 6/86 | 255 | 255 | 100% | 563 | Renton Boeing Lot 12 - 7/06 | 225 | NA 125 | |
| 747 748 | Valley Center - 11/85** Lake Meridian - 4/94 | 55 172 | NA 42 | 24% | 569 570 | Renton City Municipal Garage - 6/04 Fairwood Assembly of God - 3/9: | 200 25 | 135 8 | 68% 32% |
| 751 | SR 18/Auburn-Blk Diamond Rd - 3/89 | 26 | 5 | 19% | 577 | The Church by the Side of the Rd - 1/9: | 25 | 8 | 29% |
| 752 | Tahlequah** | 36 | NA | 17/0 | 578 | Sacred Heart Church of Enumclaw - 12/94 | 25 | 25 | 1009 |
| 756 | Renton P&R - 8/01 | 150 | 124 | 83% | 579 | Kennydale United Methodist - 4/9: | 50 | 35 | 70% |
| 757 | Redondo Heights P&R - 5/05 | 697 | 51 | 7% | 581 | Normandy Park Congregational - 6/95 | 10 | 2 | 20% |
| 871.1 | Tukwila Surface Lot - 3/01 | 219 | 146 | 67% | 583 | Cornerstone United Methodist - 1/0t | 20 | 0 | 0% |
| 872 | Kent Garage - 3/02 | 874 | 693 | 79% | 589 | Vashon Epis. Ch. of the Holy Spirit - 3/97* | 23 | NA 15 | 500 |
| 872.1 873 | Kent Surface Lot - 2/01 Auburn Garage - 1/02 | 227 500 | 181 498 | 80% 100% | 590 591 | Black Diamond Masonic Lodge - 7/97 Community Bible Fellowship - 4/03 | 30 29 | 15 3 | 50% 10% |
| 873.1 | Auburn Surface Lot at Auburn Station -9/00 | 114 | 111 | 97% | 596 | Easthill Friends Church - 8/06 | 29 | 0 | 0% |
| 877 | Federal Way TC - 2/06 | 1200 | 611 | 51% | 737.1 | Ober Park Annex - 1/98** | 9 | NA | |
| | | | | | 746.1 | Tukwila (South auxiliary lot) - 3/93 | 41 | 42 | 1029 |
| | | | | | | | | | |
| | | | | | | NA = Data not available | | | ļ |
| | 5 | 5 | ŧ | 1 | | ** = Counted Quarterly | , | | |

| | County Park-and-Ride Lots 1 | | ĺ | | | | ember | _ | |
|----------------------|--|-------------|------------|--------------|------------|---|--------------|-----------|-------------|
| | mber, Park-and-Ride Name, Spaces Available | | | T T | | | | | |
| | ble spaces or spaces reverved for other uses), S llowing information is the result of a once-mon | | | | monthly | averag | | | |
| IIC IC | moving information is the result of a once-mon | itiny comp | lation of | data, not a | Inditing | averag | | | |
| OT | PERMANENT LOTS | Spaces | Count | % Used | LOT | LEASED LOTS | Spaces | Count | % Us |
| | NORTH DISTRICT | , | , | | | NORTH DISTRICT | | , | |
| | I-5/NE 65th Street/Green Lake - 1/79 | 411 | 387 | 94% | 501 | Bethany Bible Church - 11/94 | 75 | 58 | 77% |
| | Kenmore - 10/78 North Jackson Park - 3/81 | 603 | 594 50 | 99% 74% | 502 503 | Bethel Lutheran Church - 1/95 Calvary Christian Assembly Church - 11/96 | 40 125 | 26 78 | 65% 62% |
| | North Seattle - 9/82 | 143 | 145 | 101% | 504 | Korean Zion Presbyterian Church - 7/97 | 25 | 12 | 48% |
| | Northgate P&R - 9/70 | 418 | 268 | 64% | 505 | Our Savior Lutheran Church (Seattle) - 5/81 | 21 | 15 | 719 |
| | Northgate North Garage - 10/00 | 63 | 13 | 21% | 544 | Prince of Peace Lutheran Church - 6/98 | 40 | 10 | 25% |
| 709 | Shoreline - 10/80 | 384 | 261 | 68% | 553 | Sonrise Evangelical Free Church - 11/04 | 10 | 1 | 10% |
| 710 744 | 5th Ave NE/NE 133rd St - 3/81 SW Spokane Street - 12/87 | 46 55 | 10 52 | 22% 95% | 557 562 | Kenmore Community Church - 6/04 Holy Family Church - 4/90 | 15 23 | 15 12 | 100° 529 |
| | Spokane/Airport | 25 | 21 | 84% | 566 | Shoreline United Methodist Church - 11/89 | 20 | 20 | 100 |
| 753 | Northgate Transit Center - 6/92 | 296 | 296 | 100% | 576 | Aurora Church of the Nazarene - 1/95 | 116 | 134 | 1169 |
| | Northgate Transit Center Extension - 6/02 | 417 | 417 | 100% | | | | | |
| | Northgate TC Extension, Carpool - 6/02 | 75 202 | 75 210 | 100% 104% | | | | | |
| 754 | Aurora Village Transit Center - 9/94 EAST DISTRICT | 202 | 210 | 10470 | | EAST DISTRICT | | | |
| 701 | Bothell - 3/78 | 220 | 217 | 99% | 508 | Grace Lutheran Church - 10/78 | 50 | 34 | 68% |
| 702 | Brickyard Road - 10/80 | 242 | 252 | 104% | 509 | Holy Spirit Lutheran Church - 5/85 | 25 | 11 | 44% |
| 711 | Woodinville - 9/83 | 438 | 203 | 46% | 510 | Klahanie #1 - 10/85 | 30 | NA | |
| | Bear Creek - 2/89 | 310 | 309 | 100% | 511 | Mercer Island Presbyterian Church - 11/8(| 30 | NA | |
| | Eastgate - 12/78 Evergreen Point Bridge - 11/81 | 1614 51 | 1093 44 | 68% 86% | 512 513 | Mercer Island United Methodist Church - 3/8 Newport Hills Community Church - 10/79 | 18 | NA NA | |
| | Houghton - 2/88 | 470 | 172 | 37% | 513 | Newport Covenant Church - 6/81 | 75 | NA NA | |
| | Issaguah - 12/78 | Closed | | 3770 | 515 | Klahanie #3 - 10/85 | 30 | NA | ļ |
| | Kingsgate - 9/79 | 502 | 433 | 86% | 516 | Mercer Island QFC Village - 9/85 | 21 | NA | |
| | SR 908/Kirkland Way | 20 | 4 | 20% | 517 | Rose Hill Presbyterian Church - 11/81 | 40 | 32 | 800 |
| | Mercer Island - 7/89 | Closed | 27. | - | 519 | St. Luke's Lutheran Church (Bellevue) - 10/80 | 30 | 6 | 209 |
| | Newport Hills - 2/82 Overlake - 5/81 | 275 | NA 61 | 30% | 520 538 | St. Thomas Episcopal Church - 10/78 Bellevue Christian Reformed Church - 5/9 | 52 20 | 18 7 | 35° |
| 2 4 25 | Preston - 3/89 | 53 | NA | 3070 | 539 | St. Andrew's Lutheran Church - 9/97 | 20 | 4 | 209 |
| | Redmond - 5/78 | 377 | 347 | 92% | 540 | Tibbetts Valley Park - 10/97 | 27 | NA | 20. |
| 27 | South Bellevue - 2/81 | 519 | 565 | 109% | 551 | Eastgate Congregational Church - 5/04 | 20 | NA | |
| 728 | South Kirkland - 9/79 | 596 | 638 | 107% | 559 | Woodinville Unitarian Universalist Church - 3 | | 0 | 0% |
| 729 | Wilburton - 2/81 | 186 | 114 | 61% | 560 | Cottage Lake Assembly of God - 3/0: | 20 | 8 | 409 |
| | Duvall - 4/01 Tibbetts Lot | 49 | 13 | 27% | 575 | St. Margaret's Episcopal - 7/94 | 35 | NA | 110 |
| 755 759 | Issaquah Highlands - 2/06 | 170 1001 | NA NA | | 584 585 | Bellevue Foursquare Church - 6/95 Lake Washington Christian Church - 9/95 | 27 | 4 | 119 159 |
| 351 | Overlake TC at NE 40th - 4/02 | 170 | 184 | 108% | 588 | Sammamish Hills Lutheran Church - 1/96 | 54 | NA | 13, |
| | Issaquah Interim - 6/06 | 170 | NA | | 901 | Initial Tropical Plants - 2/06 | 41 | NA | |
| 354 | South Sammamish - 3/06 | 265 | NA | | 902 | First Church of Christ Science - 2/0t | 55 | NA | |
| 120 | SOUTH DISTRICT | 1 250 | 154 | 400/ | 501 | SOUTH DISTRICT | 1 20 | | 1.00 |
| | Auburn - 10/77 Burien - 4/78 | 358 385 | 174 365 | 49% 95% | 521 523 | Kent Covenant Church - 10/96 Farmer's Park - 4/82 | 20 25 | 5 | 109 209 |
| | Federal Way/S. 320th St - 11/79 | 877 | 541 | 62% | 524 | Renton First Baptist Church - 4/8(| 96 | 60 | 639 |
| | Kent/James St - 10/77 | 713 | 112 | 16% | 527 | Kent United Methodist Church - 6/80 | 23 | 9 | 399 |
| | Kent/Des Moines - 2/80 | 370 | 359 | 97% | 528 | Valley View Christian Church - 1/88 | 20 | 0 | 0% |
| | Maple Valley - 9/82 | 122 | 95 | 78% | 530 | Nativity Lutheran Church - 8/81 | 49 | 34 | 69% |
| | Ober Park - 11/85** | 48 | NA 106 | 10007 | 531 | Our Saviour's Baptist Church - 11/85 | 24 | 8 | 339 |
| | Olson/Myers - 9/79 Peasley Canyon Road/W. Valley Hwy | 98 54 | 106 44 | 108% 81% | 533 536 | Renton Fred Meyer - 10/96 New Life Church @ Renton - 6/96 | 21 25 | 30 15 | 143 609 |
| | Renton Highlands - 4/87 | 146 | 109 | 75% | 541 | Sunrise United Methodist Church - 4/98 | 25 | 15 | 4% |
| | South Federal Way - 6/87 | 515 | 456 | 89% | 542 | All Saints Lutheran Church - 6/98 | 75 | 71 | 959 |
| 42 | Twin Lakes - 6/01 | 600 | 99 | 17% | 543 | St. Columba's Episcopal Church - 6/98 | 15 | 1 | 7% |
| 43 | South Renton - 12/80 | 373 | 373 | 100% | 547 | St. Luke's Lutheran Church (Fed Way) -7/98 | 20 | 0 | 0% |
| 45 | Star Lake - 2/81 | 540 | 412 | 76% | 550 | Beverly Park First Baptist Church - 7/02 | 12 | 0 | 0% |
| 46 47 | Tukwila - 6/86 Valley Center - 11/85** | 255 55 | 255 NA | 100% | 563 569 | Renton Boeing Lot 12 - 7/06 Renton City Municipal Garage - 6/04 | 225 200 | 71 128 | 32° |
| | Lake Meridian - 4/94 | 172 | 36 | 21% | 570 | Fairwood Assembly of God - 3/9: | 25 | 7 | 289 |
| 51 | SR 18/Auburn-Blk Diamond Rd - 3/89 | 26 | 4 | 15% | 577 | The Church by the Side of the Rd - 1/9: | 28 | 2 | 79/ |
| 52 | Tahlequah** | 36 | NA | | 578 | Sacred Heart Church of Enumclaw - 12/94 | 25 | 24 | 96 |
| | Renton P&R - 8/01 | 150 | 122 | 81% | 579 | Kennydale United Methodist - 4/9: | 50 | 48 | 96 |
| | Redondo Heights P&R - 5/05 | 697 | 42 | 6% | 581 | Normandy Park Congregational - 6/95 | 10 | 1 | 109 |
| | Tukwila Surface Lot - 3/01 | 219 | 134 | 61% | 583 | Cornerstone United Methodist - 1/0t | 20 23 | 2 NA | 109 |
| | Kent Garage - 3/02 Kent Surface Lot - 2/01 | 874 227 | 510 169 | 58% 74% | 589 590 | Vashon Epis. Ch. of the Holy Spirit - 3/97* Black Diamond Masonic Lodge - 7/97 | 30 | NA 17 | 579 |
| | Auburn Garage - 1/02 | 500 | 494 | 99% | 591 | Community Bible Fellowship - 4/0: | 29 | 1/ | 3% |
| | Auburn Surface Lot at Auburn Station -9/00 | 114 | 112 | 98% | 596 | Easthill Friends Church - 8/06 | 20 | 0 | 0% |
| | Federal Way TC - 2/06 | 1200 | 728 | 61% | 737.1 | Ober Park Annex - 1/98** | 9 | NA | |
| | | | | | 746.1 | Tukwila (South auxiliary lot) - 3/93 | 41 | 41 | 100 |
| | | | | | | | | | |
| | | - | | - | | NA = Data not available | - | | - |
| | | 1 | 1 | 1 | | ** = Counted Quarterly | 1 | 1 | i . |

| , , , , | | 1 | | | | | | | |
|-------------------|--|------------|------------|--------------|------------|--|-----------|----------|--------------|
| | imber, Park-and-Ride Name, Spaces Available (ible spaces or spaces reverved for other uses), S | | | He | - | | | | - |
| | ollowing information is the result of a once-mor | | | | monthly | averag | | | |
| | | | | | | | | | 1 |
| OT | PERMANENT LOTS | Spaces | Count | % Used | LOT | LEASED LOTS | Spaces | Count | % l |
| | NORTH DISTRICT | , | , | | | NORTH DISTRICT | , | , | |
| 703 | I-5/NE 65th Street/Green Lake - 1/79 | 411 | 362 | 88% | 501 | Bethany Bible Church - 11/94 | 75 | 53 | 71 |
| 704 | Kenmore - 10/78 | 603 | 600 | 100% | 502 | Bethel Lutheran Church - 1/95 | 40 | 24 | 60 |
| 705 706 | North Jackson Park - 3/81 North Seattle - 9/82 | 68 143 | 40 143 | 59% 100% | 503 504 | Calvary Christian Assembly Church - 11/96 Korean Zion Presbyterian Church - 7/97 | 125 25 | 81 14 | 6: 5: |
| 707 | Northgate P&R - 9/70 | 418 | 306 | 73% | 505 | Our Savior Lutheran Church (Seattle) - 5/81 | 23 | 12 | 5 |
|)7.1 | Northgate North Garage - 10/00 | 63 | 15 | 24% | 544 | Prince of Peace Lutheran Church - 6/98 | 40 | 8 | 2 |
| 09 | Shoreline - 10/80 | 384 | 264 | 69% | 553 | Sonrise Evangelical Free Church - 11/04 | 10 | 2 | 2 |
| 10 | 5th Ave NE/NE 133rd St - 3/81 | 46 | 8 | 17% | 557 | Kenmore Community Church - 6/04 | 15 | 12 | 8 |
| 44 | SW Spokane Street - 12/87 | 55 | 49 | 89% | 562 | Holy Family Church - 4/90 | 23 | 14 | 6 |
| 49 | Spokane/Airport | 25 | 22 | 88% | 566 | Shoreline United Methodist Church - 11/89 | 20 | 15 | 7 |
| 53 | Northgate Transit Center - 6/92 | 296 | 296 | 100% | 576 | Aurora Church of the Nazarene - 1/95 | 116 | 137 | 1 |
| $\frac{3.1}{2.2}$ | Northgate Transit Center Extension - 6/02 Northgate TC Extension, Carpool - 6/02 | 417 75 | 417 70 | 100% 93% | | | | | ļ |
| 5.2 54 | Aurora Village Transit Center - 9/94 | 202 | 207 | 102% | | | | | - |
| J - T | EAST DISTRICT | 202 | 207 | 10270 | | EAST DISTRICT | 1 | | 1 |
| 01 | Bothell - 3/78 | 220 | 220 | 100% | 508 | Grace Lutheran Church - 10/78 | 50 | 42 | 8 |
| 02 | Brickyard Road - 10/80 | 242 | 254 | 105% | 509 | Holy Spirit Lutheran Church - 5/85 | 25 | 0 | |
| 11 | Woodinville - 9/83 | 438 | 196 | 45% | 510 | Klahanie #1 - 10/85 | 30 | 5 | 1 |
| 12 | Bear Creek - 2/89 | 310 | 310 | 100% | 511 | Mercer Island Presbyterian Church - 11/80 | 30 | 6 | 2 |
| 13 | Eastgate - 12/78 | 1614 | 1099 | 68% | 512 | Mercer Island United Methodist Church - 3/8 | 18 | 4 | 2 |
| 15 | Evergreen Point Bridge - 11/81 | 51 | 46 | 90% | 513 | Newport Hills Community Church - 10/79 | 37 | 21 | 5 |
| 17 | Houghton - 2/88 | 470 | 230 | 49% | 514 | Newport Covenant Church - 6/81 | 75 | 24 | 3 |
| 18 | Issaquah - 12/78 | Closed | 220 | C 40/ | 515 | Klahanie #3 - 10/85 | 30 | 3 | 1 |
| 19 | Kingsgate - 9/79 SR 908/Kirkland Way | 502 20 | 320 | 64% | 516 | Mercer Island QFC Village - 9/85 | 21 40 | 5 36 | 9 |
| 20 21 | Mercer Island - 7/89 | Closed | 4 | 20% | 517 519 | Rose Hill Presbyterian Church - 11/81 St. Luke's Lutheran Church (Bellevue) - 10/80 | 30 | 4 | 1 |
| 22 | Newport Hills - 2/82 | 275 | 176 | 64% | 520 | St. Thomas Episcopal Church - 10/78 | 52 | 23 | 7 |
| 24 | Overlake - 5/81 | 203 | 66 | 33% | 538 | Bellevue Christian Reformed Church - 5/9 | 20 | 4 | 2 |
| 25 | Preston - 3/89 | 53 | 28 | 53% | 539 | St. Andrew's Lutheran Church - 9/97 | 20 | 3 | 1 |
| 26 | Redmond - 5/78 | 377 | 357 | 95% | 540 | Tibbetts Valley Park - 10/97 | 27 | 18 | 6 |
| 27 | South Bellevue - 2/81 | 519 | 541 | 104% | 551 | Eastgate Congregational Church - 5/04 | 20 | 13 | (|
| 28 | South Kirkland - 9/79 | 596 | 622 | 104% | 559 | Woodinville Unitarian Universalist Church - 3 | 30 | 0 | 1 |
| 29 | Wilburton - 2/81 | 186 | 149 | 80% | 560 | Cottage Lake Assembly of God - 3/0: | 20 | 8 | 4 |
| 31 | Duvall - 4/01 | 49 | 15 | 31% | 575 | St. Margaret's Episcopal - 7/94 | 64 | 25 | 3 |
| 55 | Tibbetts Lot | 170 | 157 | 92% | 584 | Bellevue Foursquare Church - 6/95 | 35 | 5 | 1 |
| 59 | Issaquah Highlands - 2/06 | 1001 | 648 | 65% | 585 | Lake Washington Christian Church - 9/95 | 27 | 6 | 2 |
| 51 | Overlake TC at NE 40th - 4/02 | 170 | 176 | 104% | 588 | Sammamish Hills Lutheran Church - 1/96 | 54 | 39 25 | 7 |
| 2.2 54 | Issaquah Interim - 6/06 South Sammamish - 3/06 | 170 265 | 136 57 | 80% | 901 | Initial Tropical Plants - 2/06 First Church of Christ Science - 2/06 | 41 55 | 35 8 | 1 |
| 34 | SOUTH DISTRICT | 203 | 31 | 22/0 | 902 | SOUTH DISTRICT | 33 | 0 | 1 1 |
| 30 | Auburn - 10/77 | 358 | 185 | 52% | 521 | Kent Covenant Church - 10/96 | 20 | 2 | 1 |
| 32 | Burien - 4/78 | 385 | 338 | 88% | 523 | Farmer's Park - 4/82 | 25 | 8 | 1 3 |
| 33 | Federal Way/S. 320th St - 11/79 | 877 | 556 | 63% | 524 | Renton First Baptist Church - 4/80 | 96 | 65 | 6 |
| 34 | Kent/James St - 10/77 | 713 | 121 | 17% | 527 | Kent United Methodist Church - 6/8(| 23 | 10 | 4 |
| 35 | Kent/Des Moines - 2/80 | 370 | 331 | 89% | 528 | Valley View Christian Church - 1/88 | 20 | 0 | (|
| 36 | Maple Valley - 9/82 | 122 | 101 | 83% | 530 | Nativity Lutheran Church - 8/81 | 49 | 33 | (|
| 37 | Ober Park - 11/85** | 48 | 37 | 77% | 531 | Our Saviour's Baptist Church - 11/85 | 24 | 12 | 5 |
| 38 | Olson/Myers - 9/79 | 98 | 102 | 104% | 533 | Renton Fred Meyer - 10/96 | 21 | 30 | 1. |
| 39 | Peasley Canyon Road/W. Valley Hwy | 54 | 49 | 91% | 536 | New Life Church @ Renton - 6/96 | 25 | 20 | { |
| 40 41 | Renton Highlands - 4/87 South Federal Way - 6/87 | 146 515 | 136 461 | 93% 90% | 541 | Sunrise United Methodist Church - 4/98 All Saints Lutheran Church - 6/98 | 25 75 | 2 70 | ç |
| 41 42 | Twin Lakes - 6/01 | 600 | 103 | 17% | 542 543 | St. Columba's Episcopal Church - 6/98 | 15 | 2 | 1 |
| +2 43 | South Renton - 12/80 | 373 | 373 | 100% | 547 | St. Luke's Lutheran Church (Fed Way) -7/98 | 20 | 0 | <u> </u> |
| +5 45 | Star Lake - 2/81 | 540 | 451 | 84% | 550 | Beverly Park First Baptist Church - 7/02 | 12 | 0 | |
| 46 | Tukwila - 6/86 | 255 | 255 | 100% | 563 | Renton Boeing Lot 12 - 7/06 | 225 | 54 | 2 |
| 17 | Valley Center - 11/85** | 55 | 3 | 5% | 569 | Renton City Municipal Garage - 6/04 | 200 | 114 | 4 |
| 18 | Lake Meridian - 4/94 | 172 | 34 | 20% | 570 | Fairwood Assembly of God - 3/9: | 25 | 7 | 2 |
| 51 | SR 18/Auburn-Blk Diamond Rd - 3/89 | 26 | 5 | 19% | 577 | The Church by the Side of the Rd - 1/9: | 28 | 3 | 1 |
| 52 | Tahlequah** | 36 | 25 | 69% | 578 | Sacred Heart Church of Enumclaw - 12/94 | 25 | 24 | ç |
| 56 | Renton P&R - 8/01 | 150 | 131 | 87% | 579 | Kennydale United Methodist - 4/9: | 50 | 53 | 1 |
| 57 | Redondo Heights P&R - 5/05 | 697 | 37 | 5% | 581 | Normandy Park Congregational - 6/95 | 10 | 2 | 2 |
| 1.1 | Tukwila Surface Lot - 3/01 | 219 | 134 | 61% | 583 | Cornerstone United Methodist - 1/0 | 20 | 6 | 3 |
| 72 | Kent Garage - 3/02 | 874 | 666 | 76% | 589 | Vashon Epis. Ch. of the Holy Spirit - 3/97* | 23 | 15 | (|
| | Kent Surface Lot - 2/01 | 227 500 | 171 497 | 75% 99% | 590 | Black Diamond Masonic Lodge - 7/97 | 30 29 | 13 | 2 |
| $\frac{73}{3.1}$ | Auburn Garage - 1/02 Auburn Surface Lot at Auburn Station -9/00 | 114 | 112 | 99% | 591 596 | Community Bible Fellowship - 4/0: Easthill Friends Church - 8/06 | 29 | 4 1 | 1 |
| 3.1 77 | Federal Way TC - 2/06 | 1200 | 631 | 53% | 737.1 | Ober Park Annex - 1/98** | 9 | 4 | |
| ′ ′ | 1 variating 10 - 2/00 | 1200 | 001 | 22/0 | 746.1 | Tukwila (South auxiliary lot) - 3/93 | 41 | 53 | 1 |
| | | 1 | | | | 1 | · · · | | 1. |
| | | | | | | NA = Data not available | | | |
| | | 1 | | | | ** = Counted Quarterly | 1 | 1 | 1 |