

PSRC and Regional Planning

King County Transit Task Force

May 13, 2010

Puget Sound Regional Council



REGIONAL TRENDS

LONG RANGE PLANNING FRAMEWORK

TRANSPORTATION 2040

Presentation Overview

- Regional Trends
- Long Range Planning Framework
- Transportation 2040





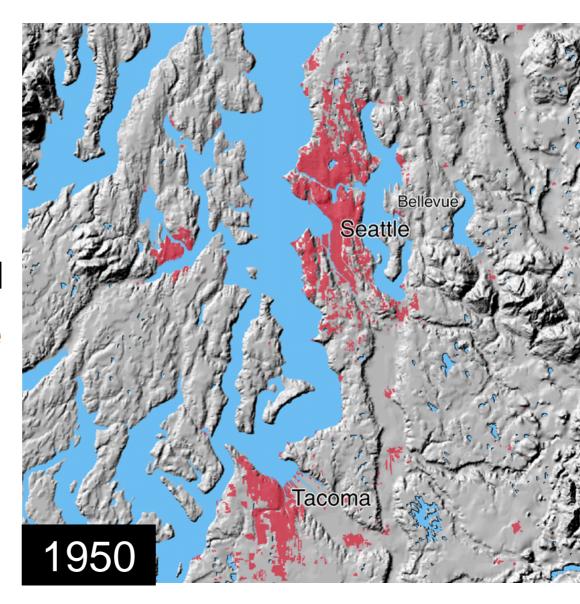
Regional Trends

Growing Urban Footprint

Central Puget Sound

1.2 million people

Washington State
2.4 million people

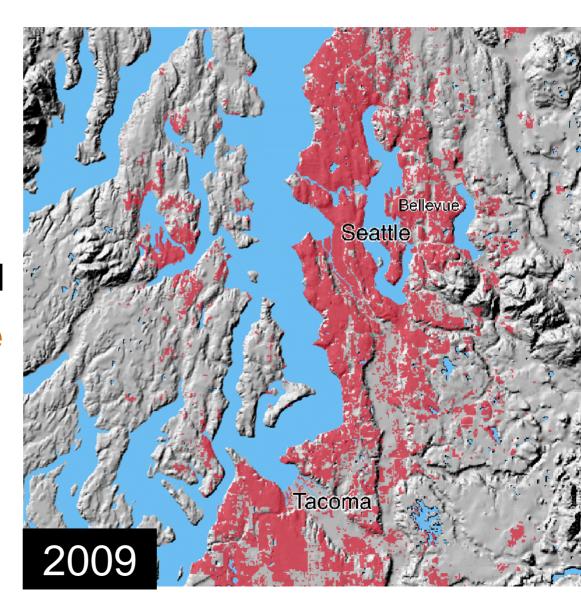


Growing Urban Footprint

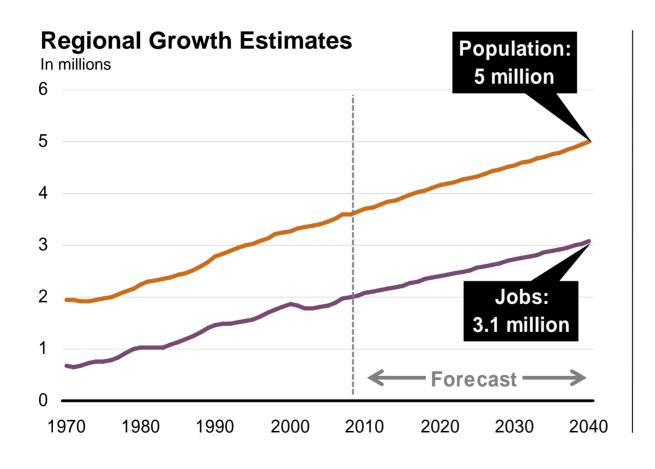
Central Puget Sound

3.6 million people

Washington State 6.3 million people



Our Region is Growing



36% increase in population

51% increase in jobs by 2040

More diverse

By 2040, 65+ population will double



BACKGROUND

REGIONAL PLANNING FRAMEWORK

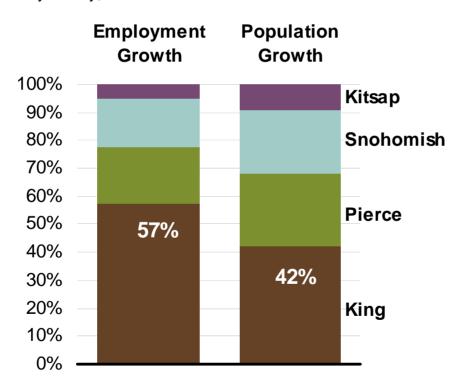
HOW ARE WE DOING?

TRANSPORTATION 2040

King County Growth

Share of Regional Growth

By county, 2000-2040



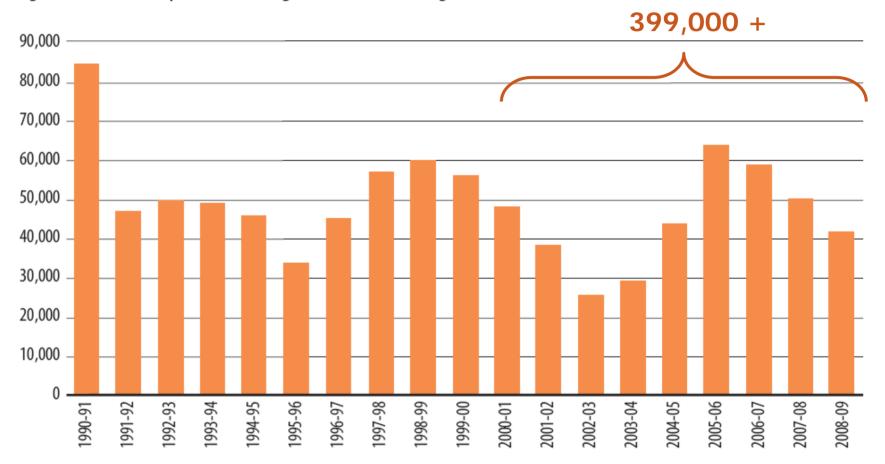
Source: PSRC Regional Growth Strategy

- 42% increase in population – approx. <u>724,000</u> people
- 57% increase in jobs by 2040 – approx. 695,000 jobs
- With largest share of job growth, more people will commute to King from other counties



2000 - 2009: Trends Support Forecasts

Figure 1. Annual Population Change in the Central Puget Sound

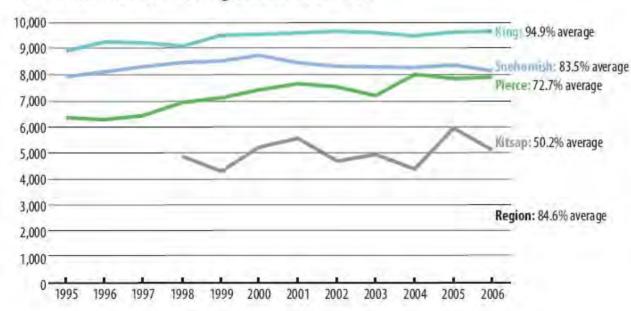


Source: U.S. Census Bureau, Washington State Office of Financial Management

Where is Growth Going?

- 1995 2006: 85% in UGA regionally
- Trending up increasingly in UGA
- Wide differences by county

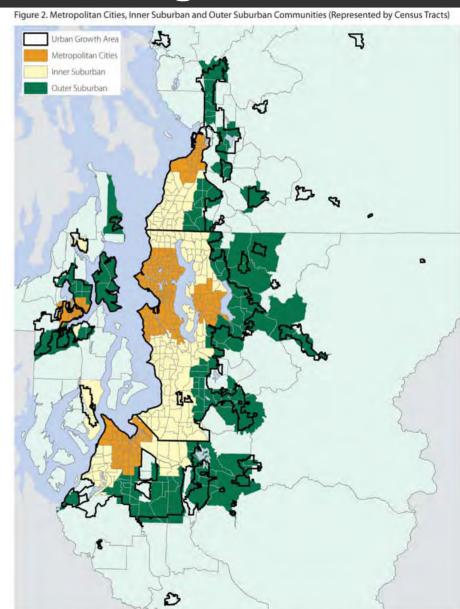
Percent Permitted New Housing Units Inside the UGA



Notes: Data are for permitted new units only, and exclude demolitions and other unit losses. Estimates for all years were calculated using 2006 urban growth area boundaries. Kitsap County's UGA was not formally approved and adopted until 1998; Kitsap County permit activity for 1995-1997 was not included when calculating the 1995-2006 regional average of percent permitted new housing units inside the UGA (84.6%).

Where is Growth Going?

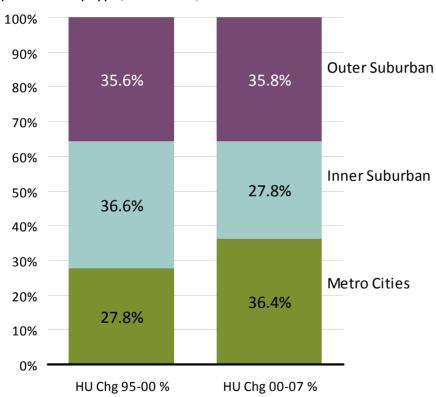
- Looked at growth from two periods under GMA:
 - 1995 2000
 - 2000 2007
- In three basic parts of the Urban Growth Area:
 - Metropolitan Cities
 - Inner suburban areas
 - Outer suburban areas



Where is Growth Going – within UGA?

Distribution of Housing Unit Growth in King Co.

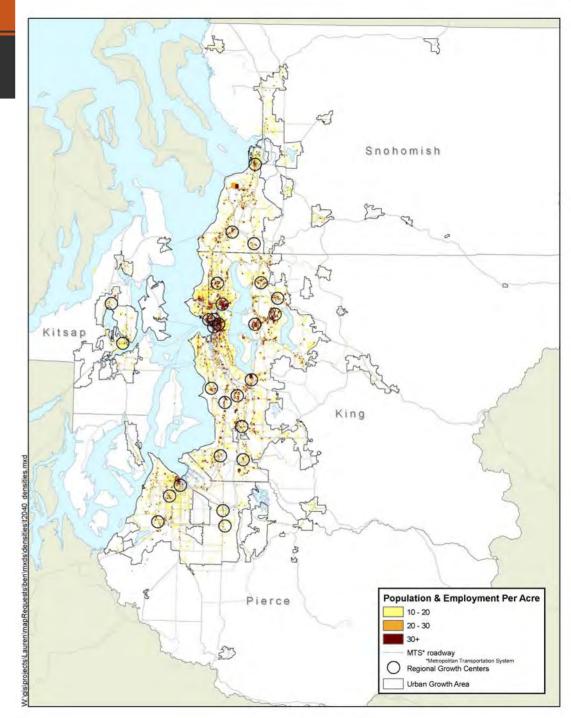
By community type, 1995-2000, 2000-07



Growth both at core and outlying Metropolitan City share growing

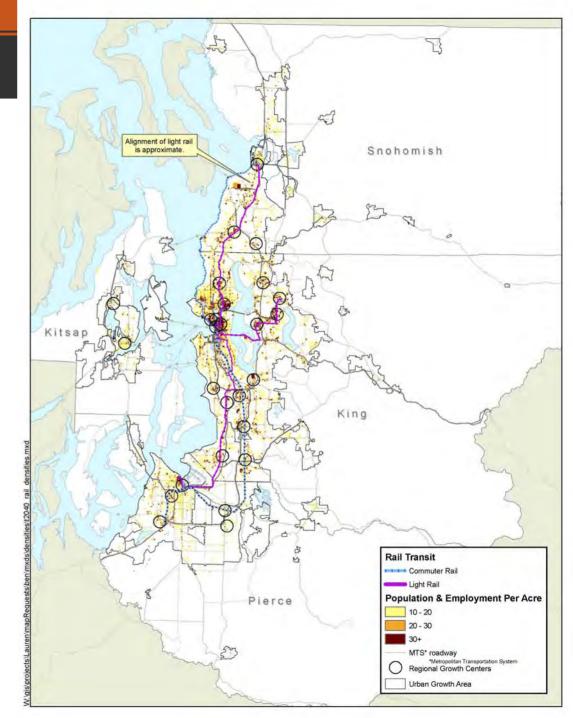
Current Densities

- Darker areas stronger transit markets
- High densities in region's centers
- King County has largest number of designated centers



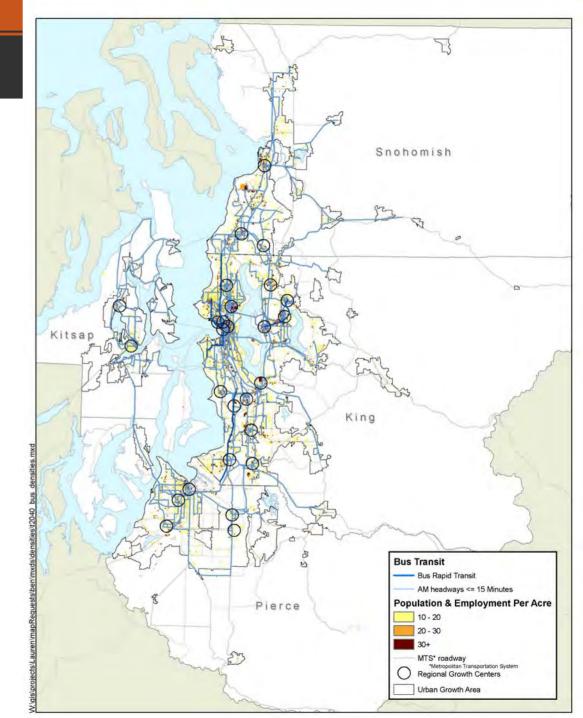
Current Densities

• Existing and planned rail links centers



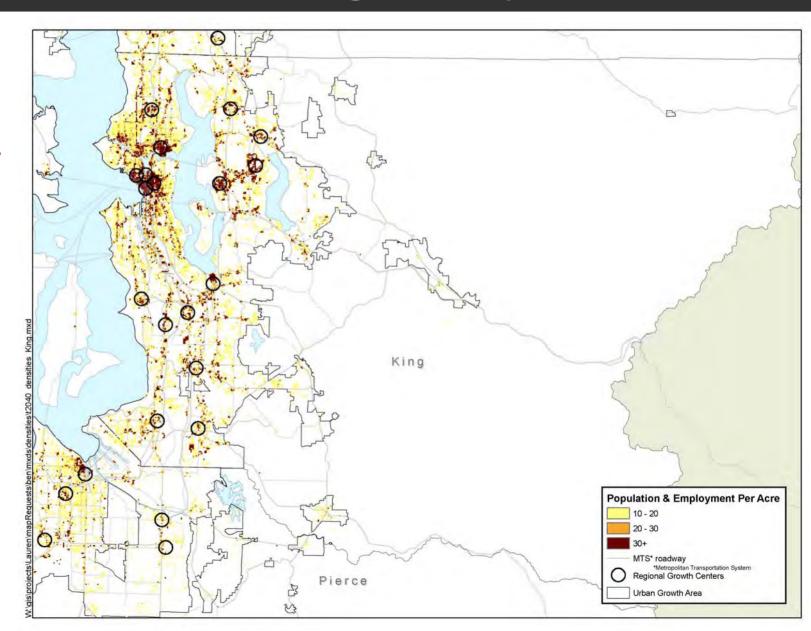
Current Densities

 Core bus network provides frequent service throughout region



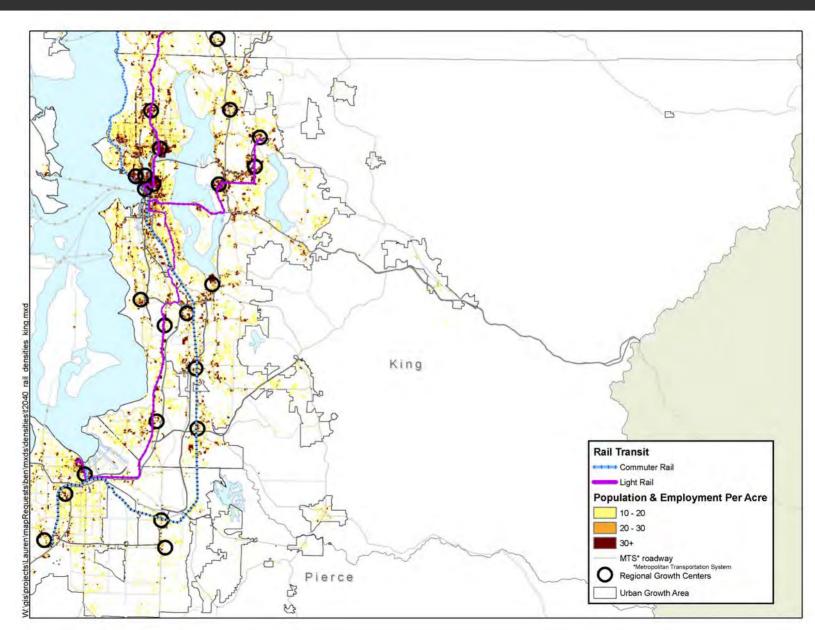
Current Densities: King County

Darker areas stronger transit markets



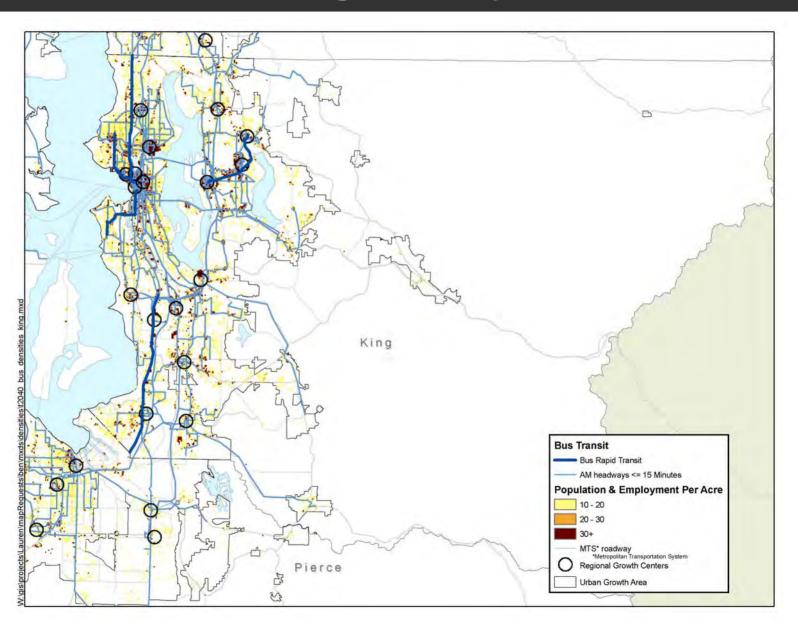
Current Densities: King County

Existing and planned rail



Current Densities: King County

Core bus network and planned BRT

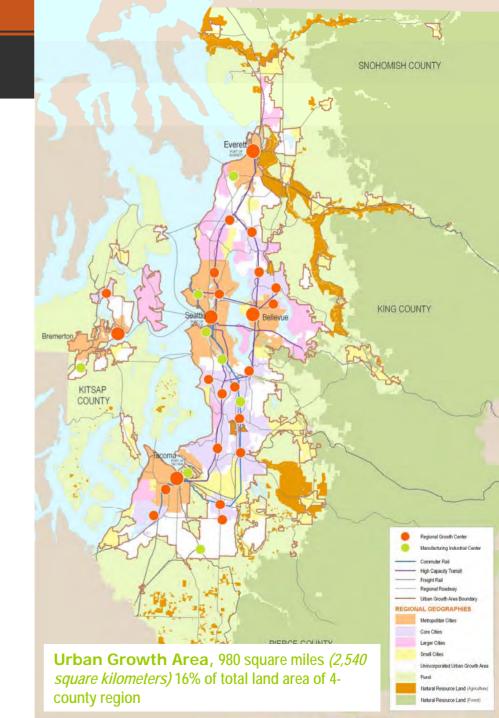




Regional Long Range Planning

VISION 2040

- Adopted April 2008
- Multicounty Planning Policies under state Growth Management Act
- Regional coordination
- Shared VISION for future
- Regional policy direction
 - Growth Management
 - Transportation (*Transportation 2040*)
 - Economic Prosperity
 (Regional Economic Strategy)
 - Environment



Regional Growth Center Manufacturing/Industrial Center Downtown Everett ☐ Urban Growth Area Paine Field/Boeing Lynnwood . Bothell Canyon Park Totem Lake Northgate . University Ballard/Interbay Community Redmond Silverdale . Overlake South Lake Union Uptown Queen Anne Downtown Bellevue Downtown Seattle First Hill/ Downtown _ Capitol Hill Bremerton Duwamish ... North Tukwila South Kitsap Renton Industrial Area Burien • Tukwila SeaTac . Kent Kent • Federal Way Auburn Port of Tacoma Downtown Tacoma Tacoma Mall . Downtown Puyallup Lakewood . South Hill . ■ Frederickson 20

Importance of Centers

27 Regional Growth Centers

King County (17)

- Auburn
- Bellevue
- Burien
- Federal Way
- Kent
- Redmond (2)
- Renton
- Seattle (6)
- SeaTac
- Totem Lake
- Tukwila

Kitsap County (2)

- Bremerton
- Silverdale

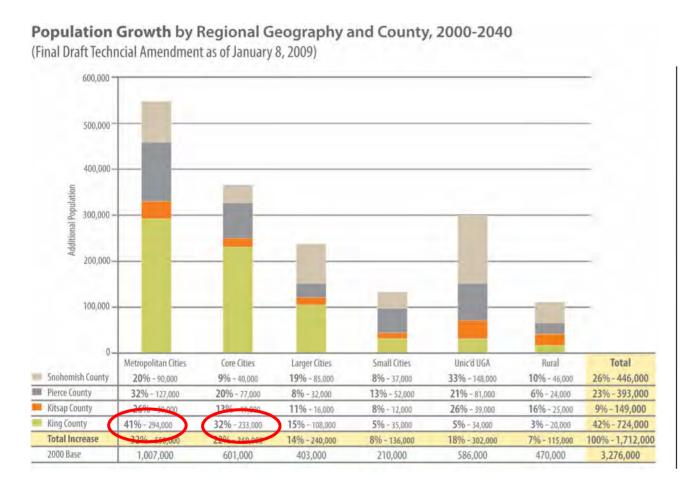
Pierce County (5)

- Lakewood
- Puyallup (2)
- Tacoma (2)

Snohomish Co (3)

- Canyon Park
- Everett
- Lynnwood

Regional Growth Strategy: King County

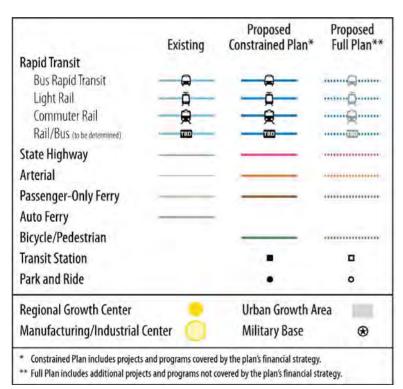


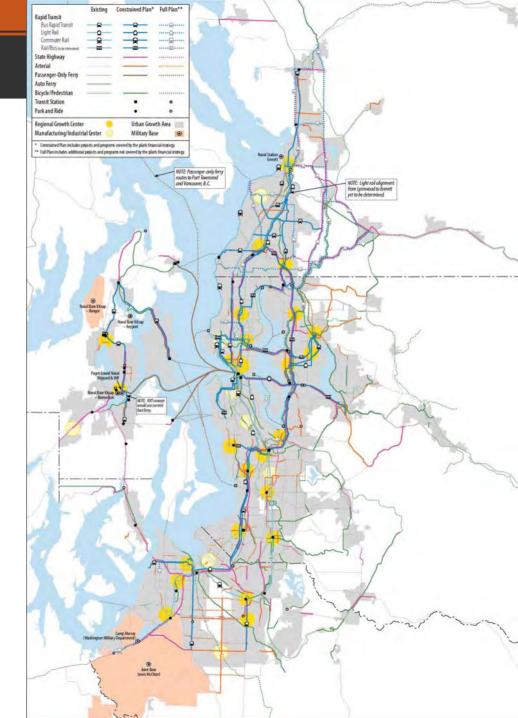
In Metropolitan and Core Cities:

- 73% increase in population
 approximately
 527,000 people between 2000 and 2040
- 83% increase in employment approximately 573,000 jobs

Transportation 2040

Over 60% of plan investments targeted to local & regional transit, ferries, bicycle & pedestrian facilities, TDM and System Management





Transportation 2040 Transit Investments

Core Transit

high frequency, all day, two way service for strongest markets

Community Connector

lower frequency, serves lower density neighborhoods

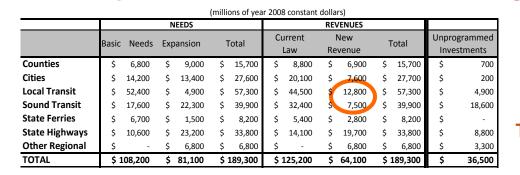
Specialized Service

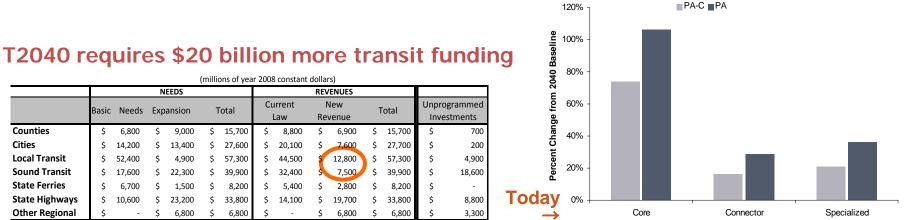
peak period commuter service

Aggressive Expansion

- \$100+ billion in transit investments
- Bus transit increases between 80% and 100%
- 68 new miles of light rail for 86 mile total system

Peak Hour Annual Bus Transit Service Increases by Type of Service





Transit Dependent Populations

- Fixed-route service provides greatest mobility options
- Some specialized service providers (e.g., Sound Transit Express) exempt from ADA Paratransit requirements

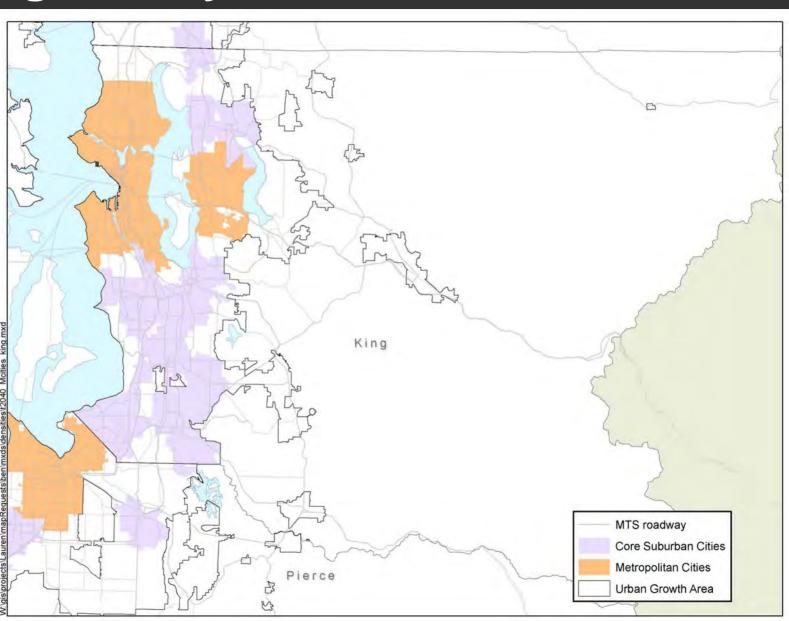
Increased need for demand response services



King County Metro & Core Cities

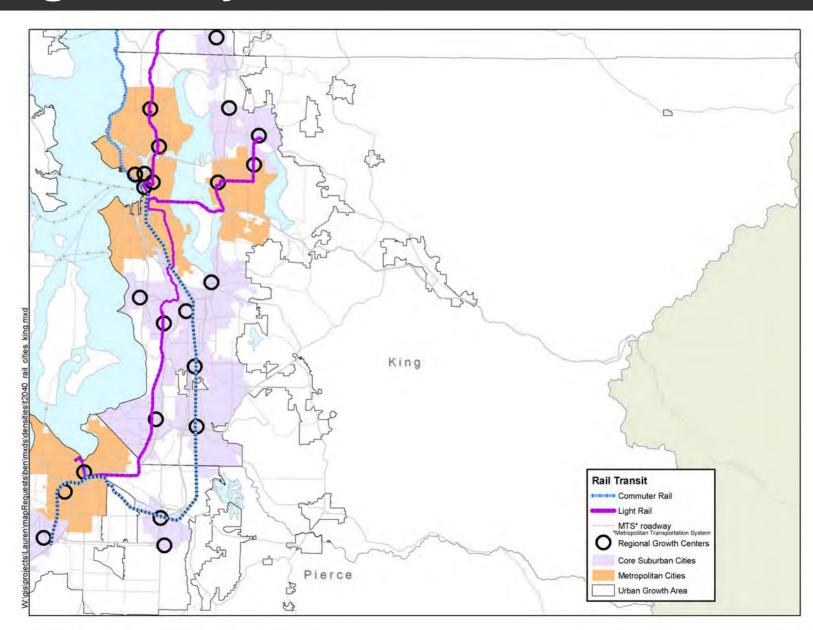
73% of planned population growth

83% of planned jobs



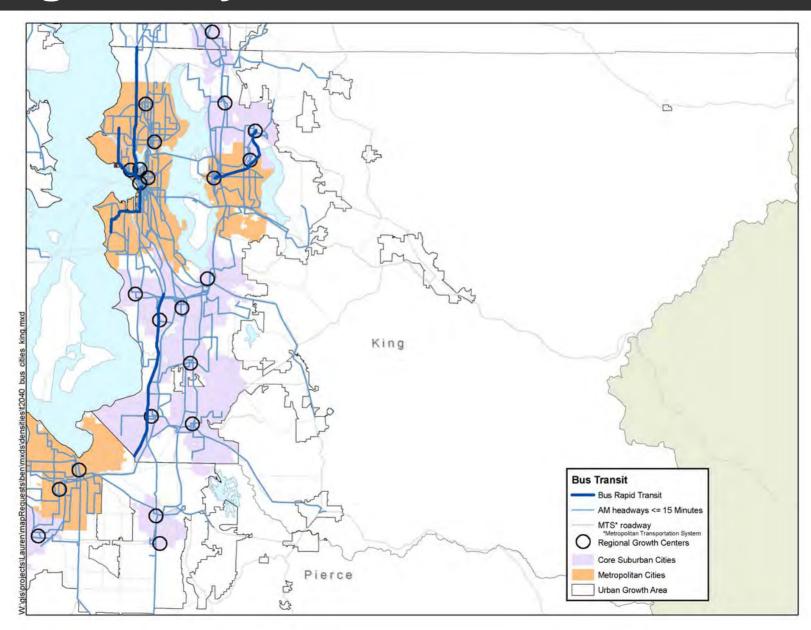
King County Metro & Core Cities

Existing and planned rail



King County Metro & Core Cities

Core bus service and planned BRT





Questions?

for more information contact: www.psrc.org

Charlie Howard
Transportation Planning Director
choward@psrc.org
206-464-7122

Puget Sound Regional Council
PSRC