
King County Agriculture Program and Farmland Preservation

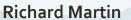
King County Agriculture Commission March 9, 2023



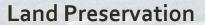




Department of Natural Resources and Parks Water and Land Resources Division



AFI Unit Manager





Ted Sullivan

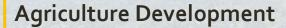
Farmland Preservation Program PBRS/CUT Strategic Planning


Bill Bernstein

PBRS/CUT Program Lead **PBRS Compliance Monitoring**

Megan Kim

PBRS Program Managemen PBRS Compliance Monitoring





Livestock Ordinance **BMP Cost Share Program**

Patrice Barrentine

Ag Commission Staff Liaison Strategic Plan Task Force Lead **Economic Development**

Eric Beach

Code/Permitting Support Integrated Drainage Program

Farmland Access

Melissa Borsting

FFF Ag Caucus Liaison Farmland Program Coordinator

Bee Cha

KC Farmland Manager Farmer Outreach and Support

Paul Fischer

Parks Forest Stewardship **Private Forest Stewardship**



Wendy Sammarco

Rural Forest Comm. Liaison **Private Forest Stewardship** Wildfire Risk Reduction

Forestry



Kathleen Farley Wolf

30-Year Forest Plan **Forest Carbon Project**




Josi West

Parks Forest Stewardship Private Forest Stewardship

AFI Agriculture Program: Guiding County Initiatives

- Comprehensive Plan
- Local Food Initiative
- Land Conservation Initiative
- Clean Water Healthy Habitat Initiative
- Strategic Climate Action Plan
- Equity and Social Justice Strategic Plan



AFI Agriculture Program

- Economic Development and Land Use
- Land Access
- Balancing Resource Needs
- Farmland Preservation



AFI Agriculture Programs: Economic Development and Land Use

- Regulatory/Permitting Assistance
- Farm Management Plans
- Farmers Markets
- Livestock Ordinance and Meat Processing
- BMP Cost-Share
- Integrated Drainage Program
- FFF Agriculture Land Resource Strategic Plan
- FarmKingCounty



AFI Agriculture Programs: Land Access

- Farmland Leasing Program
- Working Farmland Partnership (Farmto-Farmer)









AFI Agriculture Programs: Balancing Resource Needs

- Agriculture Procedures Committee
- Pre-acquisition consultation
- Decision Memo
- FFF



AFI Programs: Farmland Preservation

- Land Conservation Initiative
- Farmland Preservation Program
 - Transfer of Development Rights
 - Conservation Futures Tax
- Voluntary farmland preservation
 - Current Use Taxation
 - Public Benefit Rating System



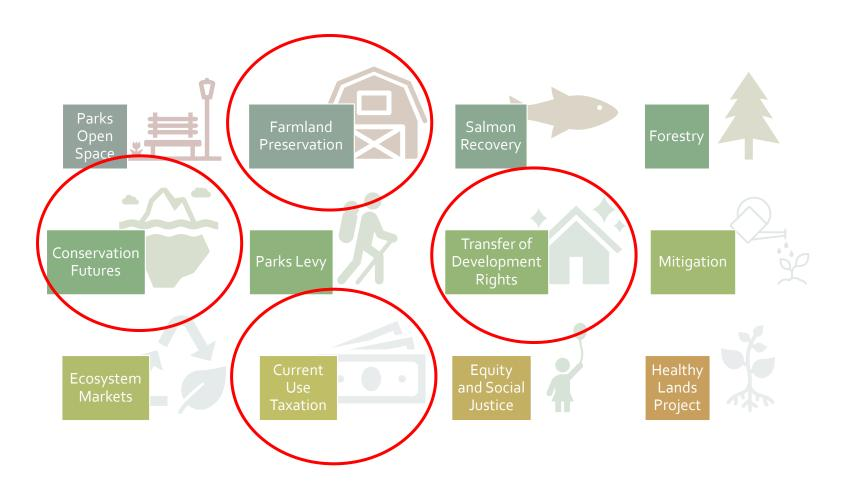


KING COUNTY LAND CONSERVATION INITIATIVE



Vision: Within the next generation, protect the remaining high conservation value open spaces while ensuring equitable access for all.

LCI: Coordinated strategy to accelerate our work



65,000 acres

Tax incentives for private landowners

New acquisitions by King County and/or partners


20,000 acres 45,000 acres
40% 60%
fee easement



Farmland Preservation Program (FPP)

Program Goals

- Preserve farmland and open space
- Meet LCI acquisition targets
- Reduce future resale value
- Achieve multi-benefit objectives
- Ensure easement compliance
- Encourage land farmed for food
- Program benefits distributed equitably



Transfer of Development Rights Program (TDR)



TDR Program Goals

- Permanently protect open space
- •Direct new residential and commercial development into Urban Areas, and away from Rural and Resource lands
- Program is voluntary, incentive-based and marketdriven

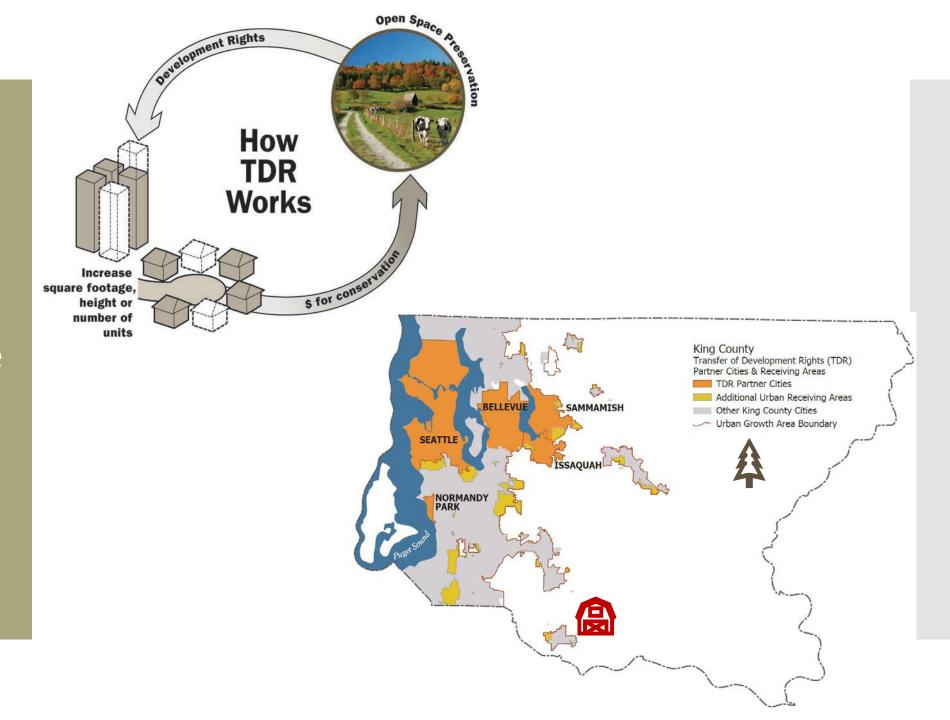


TDR Framework

Sending Sites:

Rural and Resource Zones

Receiving Sites: Urban Zones



TDR Options

KING COUNTY TDR BANK

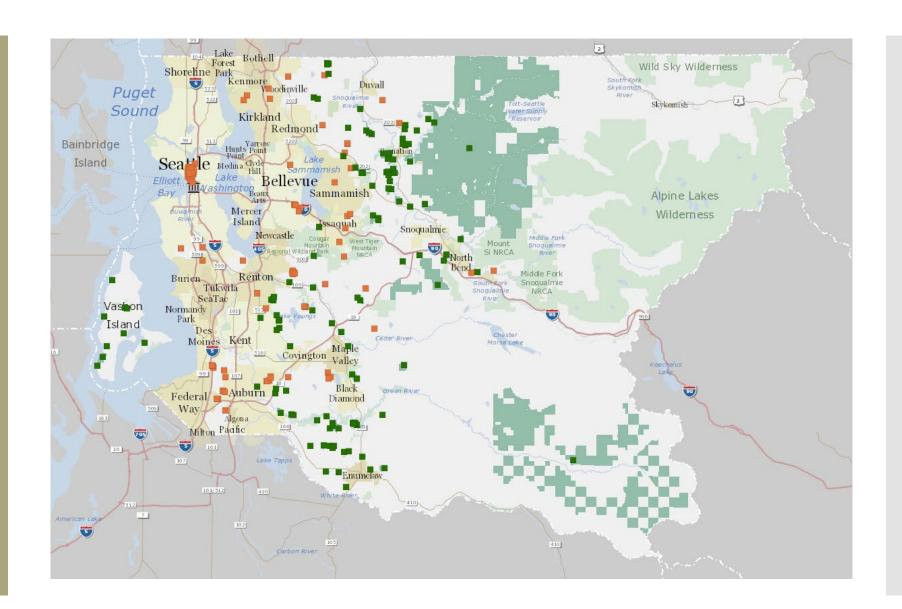
- Purchase development rights based on easement value
- Facilitate markets in cities (KC and Cities adopt ILAs)
- Sell development rights to developers in cities
- Use proceeds to buy more development rights

PRIVATE TDR PROGRAM

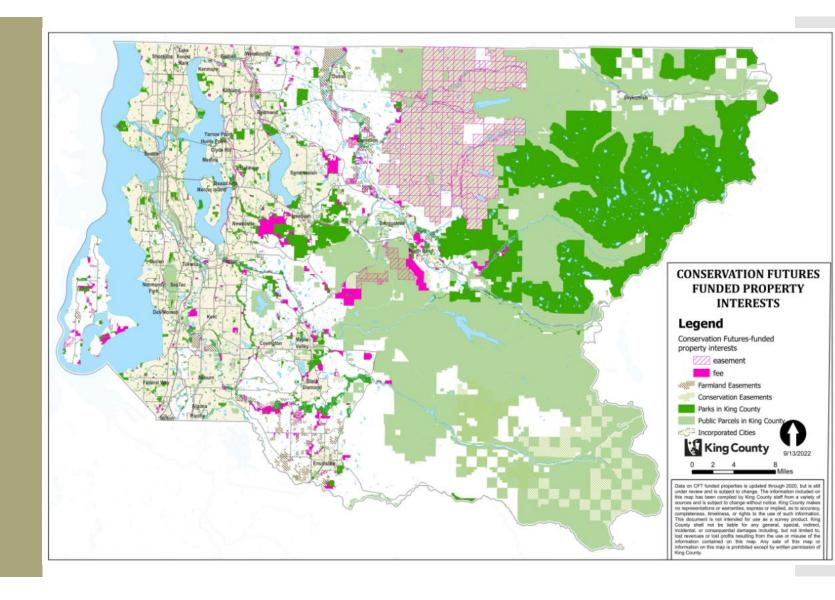
- Landowner voluntarily grants a conservation easement to King County (No \$ is paid for the easement)
- King County "certifies" resulting TDRs in landowner's name
- King County facilitates transactions and helps match private buyers and sellers.
- Private enrollments typically involve smaller single-family lots

TDR Sites

- 147 Sending Sites
- 126 Receiving Sites
- 146,000 acres preserved



Conservation Futures Tax (CFT)



Current Use Taxation

- Farm and Agriculture
- Public Benefit Rating System



Farm and Agricultural Land



Public Benefit Rating System (PBRS)



Public Benefit Rating System (PBRS)

Categories

- Surface water quality buffer
- Significant wildlife habitat
- Farm and agriculture land
- Forest stewardship land
- Urban open space
- Rural open space
- Historic landmark
- Aquifer protection area
- Public access/trail
- Watershed protection area



Questions?

