Four Horsemen Brewery

Tubric Submitted a meeting submitted on record

Four Horsemen Brewery

To Odn M

To

You all have no idea the amount of stress this ordinance and King County permitting department have put on myself, my family and my business. We have been mentally damaged, financially damaged, and physically damaged all from the corruption in our system. This ordinance is absolute garbage and is another thing that proves how oppressive our local government has become. We have had to spend so much wasted time fighting just to be able to have a business, that we barely have the ability to run it. We should all be ashamed of King County and how bad, how corrupt, how inept and discriminatory our whole system and local government is, and the fact that we have all let it get this bad. Our types of businesses have been blamed as being harmful to the environment, yet because of King County's lack of good infrastructure, billions of gallons of raw sewage has dumped into our waters over the years, yet we are the ones who are damaging the environment. King County doesn't even care to fix our garbage issues, and given the fact that our recycling programs are maybe 30% effective, yet again, we are the ones that are harmful to the environment. What exactly do we pay this county to do? I don't even see any good infrastructure period, yet you want everyone in the rural areas who has a business to go into urban where you can't even support who is already there. I am so ashamed of our county and flabbergasted that it can be so blatantly hypocritical. If Dr. Martin Luther King were here today, he would be ashamed to have his name associated with this county. We all have a dream. We want to be able to equally live, having successful and fruitful lives, being able to enjoy our family, our friends, and just enjoy life itself. Well this is not a dream, this is a nightmare, and King County has nobody to blame but themselves for the issues we have today. Our government should not be micromanaging and oppressing its people. This ordinance and others like it, leading to the zoning code we have today, is a huge piece of evidence that is exactly why people hate King County. We are the worst county when it comes to supporting agriculture, local businesses, and its residents. King County has no accountability to the people. As residents, we have no recourse when we are wronged by King County, whether from wrong information, retaliatory actions, dragging their feet in the permitting process, etc. We have no recourse when permitting doesn't follow their own code, the SWDM, or even state law. This ordinance even breaks multiple state laws, and as such should be completely thrown out the window. Stop micromanaging us. (Stop oppressing us. Stop punishing everyone else for the county's mistakes, for the lack of understanding of the comprehensive plan, and the complete inability to create a reasonable zoning code. RCW 66.08,120

If you want accountability from the people, how about you start with the government having accountability first? As such, given the fact that this whole ordinance initiated from a study that represented only .01% of the ENTIRE Unincorporated areas, yet then will blanket the other COMPLETELY UNREPRESENTED 99.99%. Do you realize how bad of a study this was, when your using the results from

5018 2E6 1 1 VW 8: 53

BECEINED

001 =HB 9/16/19 such a miniscule area? This would be like conducting a random medical study, where after one person, the results are in, so let's now take it to the rest of the population.

In 2008, ordinance 16323 was introduced. This ordinance removed several items from the Home Occupation code, specific items that were explicitly allowed, because of the concern that by having this list, that other things not on the list would then not be allowed.

In 2011, ordinance 17191, items that were previously removed in order to avoid confusion on what was allowed, were then explicitly disallowed, as if the ordinance in 2008 was erased from memory??? This ordinance also added heavily restrictive requirements for home occupations that were completely unreasonable, where hourly limitations are so restrictive, that it basically almost completely excludes the ability to operate certain types of businesses just based on the hourly limitation set.

King County has absolutely failed when it comes to supporting residents and local businesses. Upon attending the Craft Brewers Conference, we have talked with people from other states, where their city or county would literally pay us over \$100,000 just to come to where they are at, because they know the value that our businesses bring to the communities. Why is that King County completely fails to realize the value of our businesses? Is it because our county is ignorant to understanding this, or is there some hidden agenda to keep our businesses from operating? Why will King County not support us? What exactly is going on behind closed doors that we are not seeing? We may not see it now, but believe me the truth will come out, and when that time comes, everyone involved in enabling this corrupt system will be exposed, and Karma will for sure come around.





Dominique iorgerson

Failed sewage pumps led to 2.1 million gallon spill into Puget Sound

JUL 30, 2019 at 7:41 AM

BY



John Ryan

PLAYING1 MIN LEFT

More

King County officials have shed new light on the latest sewage spill to sully Seattle waters this summer: Backup pumps at Seattle's main sewage treatment plant failed during an overnight power outage.

Just after 1 a.m. on July 19, about 10,000 Seattle City Light customers from Ballard to South Lake Union lost power after a utility pole just southeast of the Ballard Bridge caught fire.

At the West Point sewage plant near Discovery Park, voltage weakened briefly—dropping to two-thirds of its proper level for less than a second, according to City Light.

The momentary disturbance was enough to cause wastewater-handling pumps at the plant to shut down.

Backup pumps quickly kicked in, but, according to King County officials, the backup pumps started vibrating badly, and they shut down too.

Over a 27-minute span ending at 2:05 a.m., 2.1 million gallons of untreated water and sewage were shunted around the treatment plant and straight to Puget Sound.

An outfall pipe spewed the mix 490 feet off shore and 35 feet deep.

FHB 003

Beaches in Seattle and in Kitasp County were closed for four days because of high levels of fecal coliform bacteria. Shellfish harvesting in parts of Bainbridge Island and Kitsap County remains closed.

Larry Altose with the Washington Department of Ecology said the agency's investigation into the spill will take "at least some number of weeks."

"We are worried about how vulnerable our wastewater system is to momentary power outages," attorney Katelyn Kinn with Puget Soundkeeper said in an email.

She called this spill both "awful" and "frustrating," since much bigger discharges routinely occur without media attention or public interest.

"'Normal' operations of King County's wastewater system dumps 4.6 [million gallons] of sewage into Puget Sound on average every single day," Kinn said.

Almost any time it rains hard, outdated sewer pipes beneath Seattle are hit with more than they can handle, and a soup of untreated sewage and stormwater runoff goes directly into Puget Sound.

According to a report by the King County Department of Natural Resources and Parks, which runs the wastewater treatment system serving Seattle, such "combined sewage overflows" sent 1.7 billion untreated gallons into Puget Sound in 2017.

One storm on Dec. 19, 2017, sent more than 90 million gallons into the Duwamish River, in neighborhoods where lifespans are 13 years shorter than wealthier parts of Seattle.

"Shouldn't that have been newsworthy?" Kinn said.

Correction, 9:50 a.m., 7/30/19: Power at the sewage plant fluctuated but did not go out entirely, according to Seattle City Light. A previous version of the story said the plant lost power.

King County employee closes gate, allows 230,000 gallons of untreated sewage into people's yards

By: Linzi Sheldon

Updated: Jun 20, 2019 - 6:03 PM

FHB OOY









King County employee closes gate, allows 230,000 gallons of untreated sewage into people's yards

- People living at more than a dozen properties on Lake Ballinger in Edmonds had untreated sewage in their yards, covering items
- Records show the employee at fault was not assigned to be working at the Lake Ballinger pump station that day
- Records also show he could have caused an explosion at another pump station less than a month before this
 incident

FHB005

Internal emails reveal a King County employee, already under disciplinary review for creating an "unsafe work environment" less than a month earlier, caused more than 230,000 gallons of untreated sewage to spew into people's backyards along Lake Ballinger in Edmonds.

Records show he closed a gate he had no training or authorization to operate.

Content Continues Below

"I was like, 'Ohhh! My worst nightmare has occurred," Julie Rose said.

Her video from March 14 shows raw sewage pouring out of the sewer hole in the Roses' backyard, soaking the sandbox where her kids had been playing that day and the kids' toys. Fourteen properties, including the Roses', were affected by the sewage spill.



Discover the 6 Secrets of Investing

By Wells Fargo

"They came running in and were like, 'Mom! There's water going everywhere!" she said.

There was so much pressure, the grout around the base of a maintenance hole had simply come off.

"I am thinking any minute, I'm going to get sewer -- spewing at the same rate and magnitude that's coming out of this in my house," Rose said.

"Out of your toilets," reporter Linzi Sheldon said.

"Right!" said Rose.

A backflow preventer saved that from happening. Click here to read more.

But Julie Rose wasn't the only one in panic mode. Down the street, Mitchell Lewis was already calling the water company.


FH8006

"It could've probably filled up a couple of swimming pools in about a half an hour," he said. An employee had closed the gate at the Lake Ballinger pump station and sewage was backing up and then pouring out by the second.



Linzi Sheldon ✓@LinziKIRO7

THIS is sewage water pouring into an #Edmonds family's backyard. They were one of more than a dozen impacted when a King Co employee closed a gate he NEVER should have been touching! Tonight on @KIRO7Seattle I'm asking how this could've happened and how they made it right



13 2:13 PM - Jun 20, 2019 Twitter Ads info and privacy

16 people are talking about this

"Did it smell?" KIRO 7 reporter Linzi Sheldon asked Lewis.

"It did, it did," he said. "After it kind of stopped running... oh yeah, it started to kind of smell. It was like, 'Oh, that is sewage!"

Lewis said the water reached about a foot deep in the middle of his yard.

The cost to fix the damage at all 14 properties affected? About \$300,000.

"What do you have to say to these residents who had to deal with this overflow in their backyards?" KIRO 7's Linzi Sheldon asked Christie True, director of King County's Department of Natural Resources and Parks.

KHB 008

"We're very sorry that this happened," she said.

Emails reveal the employee at fault was "not assigned or authorized to work" at the pump station at all that day.

And, KIRO 7 found out, less than a month before this overflow, this employee created a "serious and unsafe work environment" at another King County location, where he "could have caused an explosion" by improperly operating a grinder.

"Why was he even on the job to be able to go to Lake Ballinger?" Sheldon asked True.

"Well, I would just say, in general, with our employees, when there's a performance problem, we work with that employee to address any performance problem, provide more training if necessary," True said.

King County later said that the employee's previous mistake was being reviewed in a disciplinary process that was underway when the mistake happened.

True said the employee has since been fired.

"I'd like to say, actually, human errors related to overflows is very rare in our system," True said.

KIRO 7 reviewed King County's 11 sewer overflows since its massive spill at the West Point treatment plant in February of 2017.

Nearly all were some kind of mechanical failure, from valves to pumps to power outages with no stand-by generator on site. It's the result, True said, of aging equipment and infrastructure that King County is spending \$450 million over six years to upgrade.

The largest spill was a result of faulty wiring and a lack of battery back-up at the Sweyolocken pump station in February. About 610,000 gallons of sewage spilled into Lake Washington.

"So that's an example where we learn from what may have happened at one pump station and then we want to make sure that we don't have a similar situation in another pump station," True said.

As for Lake Ballinger, neighbors said it took about a month for King County to replace lawns, sand, soil, and toys and play sets.

"They wanted to make sure that they made everything really safe for the kids," Julie Rose said. She's placed new items farther away from that sewer hole, just in case.


"I'm just so thankful that they put in all of the effort and energy that they could in making it right," she said

Residents asked KIRO 7 why there was no alarm when that gate was closed and Sheldon asked King County about it.

They told her the gate control doesn't have an alarm and they're not installing one, because only authorized operators are supposed to use it.

King County also said they're continually evaluating how to "minimize risks through training and capital investments" -- though they did not say how.

FHB 000



8. For a major communication facility, if there is another major communication 2984 facility within one mile of the site of the proposed facility, the level of NIER at the points 2985 identified in subsection B.7. as measured within ((30)) thirty days prior to application; 2986 and 2987 9. For a minor communication facility, if there is an existing major 2988 communication facility within one-half mile of the site of the proposed facility, the level 2989 of NIER at the points identified in subsection B.7. as measured within ((30)) thirty days 2990 2991 prior to the application. SECTION 47. Ordinance 10870, Section 536, as amended, and K.C.C. 2992 21A.30.080 are each hereby amended to read as follows: 2993 In the R₂ ((and)) UR, NB, CB and RB zones, residents of a dwelling unit may 2994 conduct one or more home occupations as accessory activities, only if: 2995 A. The total floor area of the dwelling unit devoted to all home occupations shall 2996 not exceed twenty percent of the dwelling unit. 2997 B. Areas within garages and storage buildings shall not be considered part of the 2998 dwelling unit and may be used for activities associated with the home occupation; 2999 $((B_{-}))$ C. All the activities of the home occupation or occupations shall be 3000 conducted indoors, except for those related to growing or storing of plants used by the 3001 3002 home occupation or occupations;

((C.)) <u>D.</u> A home occupation or occupations is not limited in the number of employees that remain off-site. No more than one nonresident employee shall be permitted to work on-site for the home occupation or occupations;

3003

3004

3005

| 3006 | ((D.)) <u>E.</u> The following ((activities are prohibited)) uses, by the nature of their |
|------|--|
| 3007 | operation or investment, tend to increase beyond the limits permitted for home |
| 3008 | occupations. Therefore, the following shall not be permitted as home occupations: |
| 3009 | 1. Automobile, truck and heavy equipment repair; |
| 3010 | 2. Autobody work or painting; |
| 3011 | 3. Parking and storage of heavy equipment; ((and)) |
| 3012 | 4. Storage of building materials for use on other properties; |
| 3013 | 5. Hotels, motels or organizational lodging; |
| 3014 | 6. Dry cleaning; |
| 3015 | 7. Towing services; and |
| 3016 | 8. Trucking, storage or self service, except for parking or storage of one |
| 3017 | commercial vehicle used in ome occupation; and |
| 3018 | 9. Veterinary clinic; |
| 3019 | $((E_{-}))$ F. In addition to required parking for the dwelling unit, on-site parking is |
| 3020 | provided as follows: |
| 3021 | 1. One stall for each nonresident employed by the home occupations; and |
| 3022 | 2. One stall for patrons when services are rendered on-site; |
| 3023 | ((F.)) G. Sales are limited to: |
| 3024 | 1. Mail order sales; |
| 3025 | 2. Telephone, Internet or other electronic commerce sales with off-site delivery |
| 3026 | and |
| 3027 | 3. Items accessory to a service provided to patrons who receive services on the |
| 3028 | premises; |

| 3029 | $((G_{-}))$ <u>H.</u> On-site services to patrons are arranged by appointment; |
|------|--|
| 3030 | ((H-)) I. The home occupation or occupations use or store a vehicle for pickup of |
| 3031 | materials used by the home occupation or occupations or the distribution of products |
| 3032 | from the site, only if: |
| 3033 | 1. No more than one such a vehicle is allowed; and |
| 3034 | 2. The vehicle is not stored within any required setback areas of the lot or on |
| 3035 | adjacent streets; and |
| 3036 | 3. The vehicle does not exceed an equivalent licensed gross vehicle weight of |
| 3037 | one ton; |
| 3038 | $((I_{\overline{-}}))$ <u>J.</u> The home occupation or occupations do not ((use electrical or mechanical |
| 3039 | equipment that results in)): |
| 3040 | 1. ((A)) Use electrical or mechanical equipment that results in a change to the |
| 3041 | occupancy type of the structure or structures used for the home occupation or |
| 3042 | occupations; or |
| 3043 | 2. ((\forall V)) Cause visual or audible interference in radio or television receivers, or |
| 3044 | electronic equipment located off-premises($(\frac{1}{2})$) or $((3. F))$ fluctuations in line voltage off- |
| 3045 | premises; |
| 3046 | K. There shall be no exterior evidence of a home occupation, other than growing |
| 3047 | or storing of plants under subsection C of this section or a permitted sign, that would |
| 3048 | cause the premises to differ from its residential character. Exterior evidence includes, but |
| 3049 | is not limited to, lighting, the generation or emission of noise, fumes or vibrations as |
| 3050 | determined by using normal senses from any lot line or on average increase vehicular |
| 3051 | traffic by more than four additional vehicles at any given time; |

| 3052 | L. Customer visits and deliveries shall be limited to the hours of 8:00 a.m. to 7:00 |
|------|---|
| 3053 | p.m. on weekdays, and 9:00 a.m. to 5 p.m. on weekends; and |
| 3054 | $((J_{\overline{-}}))$ M. Uses not allowed as home occupations may be allowed as a home |
| 3055 | industry under K.C.C. ((ehapter)) 21A.30.090. |
| 3056 | SECTION 48. Ordinance 15606, Section 20, as amended, and K.C.C. |
| 3057 | 21A.30.085 are each hereby amended to read as follows: |
| 3058 | In the A, F and RA zones, residents of a dwelling unit may conduct one or more |
| 3059 | home occupations as accessory activities, under the following provisions: |
| 3060 | A. The total floor area of the dwelling unit devoted to all home occupations shall |
| 3061 | not exceed twenty percent of the dwelling unit. |
| 3062 | B. Areas within garages and storage buildings shall not be considered part of the |
| 3063 | dwelling unit and may be used for activities associated with the home occupation; |
| 3064 | ((B.)) C. Total outdoor area of all home occupations shall be permitted as |
| 3065 | follows: |
| 3066 | 1. For any lot less than one acre: Four hundred forty square feet; and |
| 3067 | 2. For lots one acre or greater: One percent of the area of the lot, up to a |
| 3068 | maximum of five thousand square feet. |
| 3069 | ((C.)) D. Outdoor storage areas and parking areas related to home occupations |
| 3070 | shall be: |
| 3071 | 1. No less than twenty-five feet from any property line; and |
| 3072 | 2. Screened along the portions of such areas that can be seen from an adjacent |
| 3073 | parcel or roadway by the: |
| 3074 | a. planting of Type II landscape buffering; or |

| 3075 | b. use of existing vegetation which meets or can be augmented with additional |
|------|---|
| 3076 | plantings to meet the intent of Type II landscaping. |
| 3077 | ((D-)) E. A home occupation or occupations is not limited in the number of |
| 3078 | employees that remain off-site. Regardless of the number of home occupations, the |
| 3079 | number of nonresident employees is limited to no more than three who work on-site at |
| 3080 | the same time and no more than three who report to the site but primarily provide |
| 3081 | services off-site. |
| 3082 | $((E_{\overline{-}}))$ F. In addition to required parking for the dwelling unit, on-site parking is |
| 3083 | provided as follows: |
| 3084 | 1. One stall for each nonresident employed on-site; and |
| 3085 | 2. One stall for patrons when services are rendered on-site; |
| 3086 | ((F.)) G. Sales are limited to: |
| 3087 | 1. Mail order sales; |
| 3088 | 2. Telephone, Internet or other electronic commerce sales with off-site delivery; |
| 3089 | 3. Items accessory to a service provided to patrons who receive services on the |
| 3090 | premises; |
| 3091 | 4. Items grown, produced or fabricated on-site; and |
| 3092 | 5. On sites five acres or larger, items that support agriculture, equestrian or |
| 3093 | forestry uses except for the following: |
| 3094 | a. motor vehicles and parts (North American Industrial Classification System |
| 3095 | ("NAICS" Code 441)); |
| 3096 | b. electronics and appliances (NAICS Code 443); and |
| 3097 | c. building material and garden equipments and supplies (NAICS Code 444); |

| 3098 | ((G.)) H. The home occupation or occupations do not ((use electrical or |
|------|---|
| 3099 | mechanical equipment that results in)): |
| 3100 | 1. ((A)) Use electrical or mechanical equipment that results in a change to the |
| 3101 | occupancy type of the structure or structures used for the home occupation or |
| 3102 | occupations; |
| 3103 | 2. ((\forall Y)) <u>Cause visual</u> or audible interference in radio or television receivers, or |
| 3104 | electronic equipment located off-premises($(\frac{1}{2})$) or $((\frac{3}{2}-F))$ fluctuations in line voltage off- |
| 3105 | premises; or |
| 3106 | 3. Increase average vehicular traffic by more than four additional vehicles at any |
| 3107 | given time; |
| 3108 | ((H.)) I. Customer visits and deliveries shall be limited to the hours of 8:00 a.m. |
| 3109 | to 7:00 p.m. on weekdays, and 9:00 a.m. to 5 p.m. on weekends; |
| 3110 | J. The following uses, by the nature of their operation or investment, tend to |
| 3111 | increase beyond the limits permitted for home occupations. Therefore, the following |
| 3112 | shall not be permitted as home occupations: |
| 3113 | 1. Hotels, motels or organizational lodging; |
| 3114 | 2. Dry cleaning: and |
| 3115 | 3. Towing services; |
| 3116 | \underline{K} . Uses not allowed as home occupation may be allowed as a home industry |
| 3117 | under K.C.C. chapter 21A.30; and |
| 3118 | ((H.)) <u>L.</u> The home occupation or occupations may use or store vehicles, as |
| 3119 | follows: |
| 3120 | 1. The total number of vehicles for all home occupations shall be: |

| 3121 | a. for any lot five acres or less: two; |
|------|--|
| 3122 | b. for lots greater than five acres: three; and |
| 3123 | c. for lots greater than ten acres: four; |
| 3124 | 2. The vehicles are not stored within any required setback areas of the lot or on |
| 3125 | adjacent streets; and |
| 3126 | 3. The parking area for the vehicles shall not be considered part of the outdoor |
| 3127 | storage area provided for in subsection C. of this section. |
| 3128 | SECTION 49. Ordinance 10870, Section 537, as amended, and K.C.C |
| 3129 | 21A.30.090 are each hereby amended to read as follows: |
| 3130 | A resident may establish a home industry as an accessory activity, as follows: |
| 3131 | A. The site area is one acre or greater; |
| 3132 | B. The area of the dwelling unit used for the home industry does not exceed fifty |
| 3133 | percent of the floor area of the dwelling unit. |
| 3134 | C. Areas within attached garages and storage buildings shall not be considered |
| 3135 | part of the dwelling unit for purposes of calculating allowable home industry area but |
| 3136 | may be used for storage of goods associated with the home industry; |
| 3137 | C. No more than ((four)) six nonresidents who ((come to the)) work on-site ((of |
| 3138 | the home industry are employed in the home industry)) at the same time; |
| 3139 | D. In addition to required parking for the dwelling unit, on-site parking is |
| 3140 | provided as follows: |
| 3141 | 1. One stall for each non-resident employee of the home industry; and |
| 3142 | 2. One stall for customer parking: |

| | Oure 25,2019) |
|-----|--|
| 336 | is considered an accessory use)) the purpose for which land or a structure is designed, |
| 337 | built, arranged, intended, occupied, maintained, let or leased. |
| 338 | NEW SECTION. SECTION 21. A new section is hereby added to K.C.C. |
| 339 | chapter 21A.06 to read as follows: |
| 340 | Use, established: a use that has been in continuous operation for more than sixty |
| 341 | days and that conformed to King County's rules and regulations and to other applicable |
| 342 | local and state rules and regulations at the time it began operation and throughout the |
| 343 | sixty days. |
| 344 | SECTION 22. Ordinance 10870, Section 328, and K.C.C. 21A.08.010 are each |
| 345 | hereby amended to read as follows: |
| 346 | ((The use of a property is defined by the activity for which the building or lot is |
| 347 | intended, designed, arranged, occupied, or maintained. The use is considered |
| 348 | permanently established when that use will or has been in continuous operation for a |
| 349 | period exceeding sixty days. A use which will operate for less than sixty days is |
| 350 | eonsidered a temporary use, and subject to the requirements of K.C.C. 21A.32 of this |
| 351 | title.)) Uses permitted under this chapter are subject to ((A))all applicable ((requirements |
| 352 | of this code, or)) King County rules and regulations and other applicable local, state or |
| 353 | federal ((requirements, shall govern a use located in unincorporated King County)) rules |
| 354 | and regulations. |
| 355 | NEW SECTION. SECTION 23. A new section is hereby added to K.C.C. |
| 356 | chapter 21A.08 to read as follows: |
| 357 | Any accessory use not expressly permitted by this chapter or by the director shall |
| 358 | be prohibited. The director may determine whether any accessory use on a site is |

For 2018-02-11

CHAPTER 21A.08 PERMITTED USES

10870

SECTIONS:

| 21A.08.010 | Establishment of uses |
|------------|---------------------------------------|
| 21A.08.020 | Interpretation of land use tables |
| 21A.08.030 | Residential land uses |
| 21A.08.040 | Recreation/Cultural land uses |
| 21A.08.050 | General Services land uses |
| 21A.08.060 | Government/Business Service land uses |
| 21A.08.070 | Retail/Wholesale land uses |
| 21A.08.080 | Manufacturing land uses |
| 21A.08.090 | Resource land uses |
| 21A.08.100 | Regional land uses |

SECTION 328.

21A.08.010 Establishment of uses. The use of a property is defined by the activity for which the building or lot is intended, designed, arranged, occupied, or maintained. The use is considered permanently established when that use will or has been in continuous operation for a period exceeding sixty days. A use which will operate for less than sixty days is considered a temporary use, and subject to the requirements of K.C.C. 21A.32 of this title. All applicable requirements of this code, or other applicable state or federal requirements, shall govern a use located in unincorporated King County.

SECTION 329.

21A.08.020 Interpretation of land use tables. A. The land use tables in this chapter determine whether a specific use is allowed in a zone district. The zone district is located on the vertical column and the specific use is located on the horizontal row of these tables.

B. If no symbol appears in the box at the intersection of the column and the row, the use is not allowed in that district, except for certain temporary uses.

C. If the letter "P" appears in the box at the intersection of the column and the row, the use is allowed in that district subject to the review procedures specified in K.C.C. 21A.42 and the general requirements of the code.

D. If the letter "C" appears in the box at the intersection of the column and the row, the use is allowed subject to the conditional use review procedures specified in K.C.C. 21A.42 and the general requirements of the code.

E. If the letter "S" appears in the box at the intersection of the column and the row, the regional use is permitted subject to the special use permit review procedures specified in K.C.C. 21A.42 and the general requirements of the code.

F. If a number appears in the box at the intersection of the column and the row, the use may be allowed subject to the appropriate review process indicated above, the general requirements of the code and the specific conditions indicated in the development condition with the corresponding number immediately following the land use table.

G. If more than one letter-number combination appears in the box at the intersection of the column and the row, the use is allowed in that zone subject to different sets of limitation or conditions depending on the review process indicated by the letter, the general requirements of the code and the specific conditions indicated in the development condition with the corresponding number immediately following the table.

H. All applicable requirements shall govern a use whether or not they are cross-referenced in a section.





1200 King County Courthouse 516 Third Avenue Seattle, WA 98104

Signature Report

December 9, 2008

Ordinance 16323

Proposed No. 2008-0501.2 Sponsors Gossett,

1 AN ORDINANCE relating to home occupations; and 2 amending Ordinance 15606, Section 20, and K.C.C. 3 21A.30.085. 4 5 BE IT ORDAINED BY THE COUNCIL OF KING COUNTY: 6 SECTION 1. Section 2 of this ordinance amends K.C.C. 21A.30.085. One of the 7 changes being made is the deletion of K.C.C. 21A.30.085.E. The existing K.C.C. 8 21A.30.085.E. lists four specific activities that are allowed as home occupations on RA. 9 A and F zoned properties. The King County council is concerned that by listing these 10 specific activities, other legal activities that are not listed might not be allowed as home 11 occupations, even though those activities would otherwise comply with the rest of K.C.C. 12 21A.30.085. Therefore, it is the intent of the King County council that the deletions of 13 existing K.C.C. 21A.30.085.E. shall not be construed to mean that the specific activities 14 listed in that subsection are no longer allowed as home occupations. 15 SECTION 2. Ordinance 15606, Section 20, and K.C.C. 21A.30.085 16 are each hereby amended to read as follows:

| 17 | In the A, F and RA zones, residents of a dwelling unit may conduct one or more |
|----|--|
| 18 | home occupations as accessory activities, under the following provisions: |
| 19 | A. The total floor area devoted to all home occupations shall not exceed twenty |
| 20 | percent of the dwelling unit. Areas within garages and storage buildings shall not be |
| 21 | considered part of the dwelling unit and may be used for activities associated with the |
| 22 | home occupation; |
| 23 | B. Total outdoor area of all home occupations shall be permitted as follows: |
| 24 | 1. For any lot less than one acre: Four hundred forty square feet; and |
| 25 | 2. For lots one acre or greater: One percent of the area of the lot, up to a |
| 26 | maximum of five thousand square feet. |
| 27 | C. Outdoor storage areas and parking areas related to home occupations shall be: |
| 28 | 1. No less than twenty-five feet from any property line; and |
| 29 | 2. Screened along the portions of such areas that can be seen from an adjacent |
| 30 | parcel or roadway by the: |
| 31 | a. planting of Type II landscape buffering; or |
| 32 | b. use of existing vegetation which meets or can be augmented with additional |
| 33 | plantings to meet the intent of Type II landscaping. |
| 34 | D. A home occupation or occupations is not limited in the number of employees |
| 35 | that remain off-site. Regardless of the number of home occupations, the number of |
| 36 | nonresident employees is limited to no more than three who work on-site and no more than |
| 37 | three who report to the site but primarily provide services off-site. |
| 38 | E. ((In addition to activities allowed as home occupations by K.C.C. 21A.30.080, |
| 39 | the following activities are permitted: |

Ordinance 16323

| 40 | 1. Automobile, truck and heavy equipment repair; |
|----|---|
| 41 | 2. Autobody work or painting; |
| 42 | 3. Parking and storage of heavy equipment; and |
| 43 | 4. Storage of building materials for use on other properties; |
| 44 | F.)) In addition to required parking for the dwelling unit, on-site parking is |
| 45 | provided as follows: |
| 46 | 1. One stall for each nonresident employed on-site; and |
| 47 | 2. One stall for patrons when services are rendered on-site; |
| 48 | ((G.)) <u>F.</u> Sales are limited to: |
| 49 | 1. Mail order sales; |
| 50 | 2. Telephone, Internet or other electronic commerce sales with off-site delivery; |
| 51 | 3. Items accessory to a service provided to patrons who receive services on the |
| 52 | premises; ((and)) |
| 53 | 4. Items grown, produced or fabricated on-site; and |
| 54 | 5. On sites five acres or larger, items that support agriculture, equestrian or |
| 55 | forestry uses except for the following: |
| 56 | a. motor vehicles and parts (North American Industrial Classification System |
| 57 | ("NAICS") Code 441); |
| 58 | b. electronics and appliances (NAICS Code 443); and |
| 59 | c. building material and garden equipments and supplies (NAICS Code 444); |
| 60 | ((H.)) G. The home occupation or occupations do not use electrical or mechanical |
| 61 | equipment that results in: |

Ordinance 16323

| 62 | 1. A change to the occupancy type of the structure or structures used for the home |
|----|---|
| 63 | occupation or occupations; |
| 64 | 2. Visual or audible interference in radio or television receivers, or electronic |
| 65 | equipment located off-premises; or |
| 66 | 3. Fluctuations in line voltage off-premises; |
| 67 | ((I-)) H. Uses not allowed as home occupation may be allowed as a home industry |
| 68 | under K.C.C. chapter 21A.30; and |
| 69 | ((J -)) <u>I</u> . The home occupation or occupations may use or store vehicles, as follows: |
| 70 | 1. The total number of vehicles for all home occupations shall be: |
| 71 | a. for any lot five acres or less: two; |
| 72 | b. for lots greater than five acres: three; and |
| 73 | c. for lots greater than ten acres: four; |
| 74 | 2. The vehicles are not stored within any required setback areas of the lot or on |
| 75 | adjacent streets; and |
| 76 | 3. The parking area for the vehicles shall not be considered part of the outdoor |
| 77 | storage area provided for in subsection C. of this section. |
| 78 | SECTION 3. Pursuant to K.C.C. 20.44.080, the metropolitan King County |
| 79 | council finds that the requirements for environmental analysis, protections and mitigation |
| 80 | measures in K.C.C. 21A.08.085 amended by this ordinance, provide adequate analysis of |
| 81 | and mitigation for the specific adverse environmental impacts to which the requirements |
| 82 | apply. |

83 SECTION 4. If any provision of this ordinance or its application to any person or 84 circumstance is held invalid, the remainder of the ordinance or the application of the 85 provision to other persons or circumstances is not affected. 86 Ordinance 16323 was introduced on 9/29/2008 and passed as amended by the Metropolitan King County Council on 12/8/2008, by the following vote: Yes: 8 - Ms. Patterson, Mr. Dunn, Mr. Constantine, Ms. Lambert, Mr. von Reichbauer, Mr. Ferguson, Mr. Gossett and Ms. Hague No: 0 Excused: 1 - Mr. Phillips KING COUNTY COUNCIL KING COUNTY, WASHINGTON Patterson, Chair ATTEST: Anne Noris, Clerk of the Council DEEAGO ENACTED WITHOUT COUNTY EXECUTIVE'S SIGNATURE APPROVED this _____ day of ______, 2008. Ron Sims, County Executive

Attachments

None

FH 6023

Fr 2618-024



Department of Natural Resources and Parks **Wastewater Treatment Division**

West Point Treatment Plant 1400 Discovery Park Blvd. Seattle, WA 98199

July 25, 2019

Shawn McKone Washington Department of Ecology Northwest Regional Office 3190 160th Avenue SE Bellevue, WA 98008-5452

Terry Clements Public Health Seattle-King County 401 5th Avenue Seattle, WA 98104

Re: West Point Treatment Plant Bypass and Secondary Diversion, July 19, 2019

Dear Mr. McKone and Ms. Clements:

On July 19, 2019, at approximately 1:40 a.m., an estimated 2.1 million gallons (MG) of storm water and sewage bypassed West Point Treatment Plant and 0.1 MG of primary-treated flow was diverted around the plant's secondary process. The bypass was reported to the Department of Ecology and was assigned incident number 690723.

At 1:07 a.m., a power disturbance at the plant's primary substation (Canal Street) caused plant equipment to fall offline, including pumps at the Intermediate Pump Station (IPS) and at the Effluent Pump Station (EPS). At the time, plant flow was approximately 300 million gallons per day (MGD). The initiating event for the power disturbance was reported by Seattle City Light as a failed utility power pole for the Canal Street substation.

The high flows and shutdown of IPS and EPS resulted in the opening of the Emergency Bypass (EB) gate from 1:38 a.m. until 2:05 a.m. The secondary diversion occurred due to the hydraulic surge following the shutdown of IPS.

At EPS, a standby pump (EPS 3) started automatically in response to the EPS high wet well level. The EPS 3 pump reached 100% output by 1:13 a.m. only to fall offline due to high vibration. Staff are investigating the cause of the vibration trip.

Following the reset of the motor drives, each pump was restarted and placed back online with IPS and EPS pumping resuming at 1:27 a.m.

KHB 024

Shawn McKone Terry Clements July 25, 2019 Page 2

Before flow could be reestablished through the outfall, high wet well levels at the EPS triggered the closure of the primary effluent gates at 1:21 a.m. As water levels rose in the primary tanks, staff took steps to slow flow into the plant by reducing the speed of the Raw Sewage Pumps (RSPs). Staff also reduced flows coming into the plant through the Influent Control Structure (ICS). Eventually, a high level RSP wet well and a high ICS level resulted in the opening of the EB gate at 1:38 a.m.

Following the recovery and restart of the RSPs, IPS, and EPS, staff reestablished hydraulic control of the plant. With flow established through the deep water outfall, the EB gate was closed at approximately 2:05 a.m.

Plant staff successfully took grab samples of the bypass for testing with the following results:

TSS 177 mg/L BOD 114 mg/L

Fecal Coliform 3.3 x 10⁶ CFU/100 ml

The estimated 2.1 MG bypass was discharged through the plant emergency marine outfall, which is approximately 35 feet below the surface and 490 feet offshore. After the bypass, staff posted the beaches to the north and south of the plant.

Additional samples were taken from eight different locations within the marine water (maps of the sample locations are attached), and the results from those samples are summarized in the tables below.

Water Quality Sampling — Fecal Coliform test results (cfu/100 ml)

| | Sample - date and time | | | |
|--|------------------------|---------|---------|---------|
| Sample locations | July 19 | July 20 | July 21 | July 22 |
| South Beach, nearest to lighthouse (map point 5) | 41 | 4 | 4 | 9 |
| South Beach, farther from lighthouse (map point 6) | 1 | 9 | 8 | 13 |
| North Beach, nearest to lighthouse (map point 3) | 8 | 2 | 6 | <1 |
| North Beach, farthest from lighthouse (map point 4) | 160 | 5 | 3 | <1 |
| Golden Gardens, middle of beach (map point 2) | 5 | 8 | 110 | 100 |
| Golden Gardens, south of Meadow Point (map point 8) | 7 | 50 | 48 | |
| Golden Gardens, north of Shishole Marina (map point 9) | 6 | 83 | 260 | |
| Carkeek Park, south end of beach (map point 1) | 22 | 24 | 59 | 71 |

KHB 025

Shawn McKone Terry Clements July 25, 2019 Page 3

Water Quality Sampling – Enterococcus test results (cfu/100 ml)

| | Sample - date and time | | | |
|--|------------------------|---------|---------|---------|
| Sample locations | July 19 | July 20 | July 21 | July 22 |
| South Beach, nearest to lighthouse (map point 5) | 28 | 4 | 1 | 8 |
| South Beach, farther from lighthouse (map point 6) | 1 | 3 | 2 | 15 |
| North Beach, nearest to lighthouse (map point 3) | <1 | 5 | 8 | <1 |
| North Beach, farthest from lighthouse (map point 4) | 64 | 1 | <1 | 1 |
| Golden Gardens, middle of beach (map point 2) | 2 | 23 | 25 | 41 |
| Golden Gardens, south of Meadow Point (map point 8) | 12 | 5 | 25 | |
| Golden Gardens, north of Shishole Marina (map point 9) | 20 | 16 | 48 | |
| Carkeek Park, south end of beach (map point 1) | 31 | 5 | 68 | 60 |

Although a bypass and secondary diversion resulted from the power disturbance, the plant's safety interlocks operated as designed to prevent a potential flooding of the plant. In addition, staff responded quickly and competently to the event. It should be noted that their training was instrumental in their quick and capable response.

If you have additional questions concerning this event, please contact me at 206-263-9481 or Eugene Sugita at 206-477-9782.

Sincerely,

Robert Waddle

Operations & Maintenance Section Manager

I certify under penalty of law that this document and all attachments were prepared under my direction or supervision, in accordance with a system designed to assure that qualified personnel properly gathered and evaluated the information submitted. Based on my inquiry of the person or persons who manage the system, or those persons directly responsible for gathering the information, the information submitted is, to the best of my knowledge and belief, true, accurate, and complete. I am aware that there are significant penalties for submitting false information, including the possibility of fine and imprisonment for knowing violations.

cc:

Amy Jankowiak, Compliance Specialist, Department of Ecology (DOE)
Mark Isaacson, Division Director, Wastewater Treatment Division (WTD),
Department of Natural Resources and Parks (DNRP)


Jeff Lafer, Project/Program Manager IV, WTD, DNRP

Karl Zimmer, West Section Assistant Manager, WTD, DNRP

Al Williamson, West Section Assistant Manager, WTD, DNRP

FAIB ODG

Carkeek Park Sample Sites



The information included on this map has been compiled by King County staff from a variety of sources and is subject to change without notice. King County makes no representations or warranties, express or implied, as to accuracy, completeness, timeliness, or rights to the use of such information. This document is not intended for use as a survey product. King County shall not be liable for any general, special, indirect, incidental, or consequential damages including, but not limited to, lost revenues or lost profits resulting from the use or misuse of the information contained on this map. Any sale of this map or information on this map is prohibited except by written permission of King County.


Date: 7/24/2019

Notes:





Golden Gardens Park Sample Sites



The information included on this map has been compiled by King County staff from a variety of sources and is subject to change without notice. King County makes no representations or warranties, express or implied, as to accuracy, completeness, timeliness, or rights to the use of such information. This document is not intended for use as a survey product. King County shall not be liable for any general, special, indirect, incidental, or consequential damages including, but not limited to, lost revenues or lost profits resulting from the use or misuse of the information contained on this map. Any sale of this map or information on this map is prohibited except by written permission of King County.

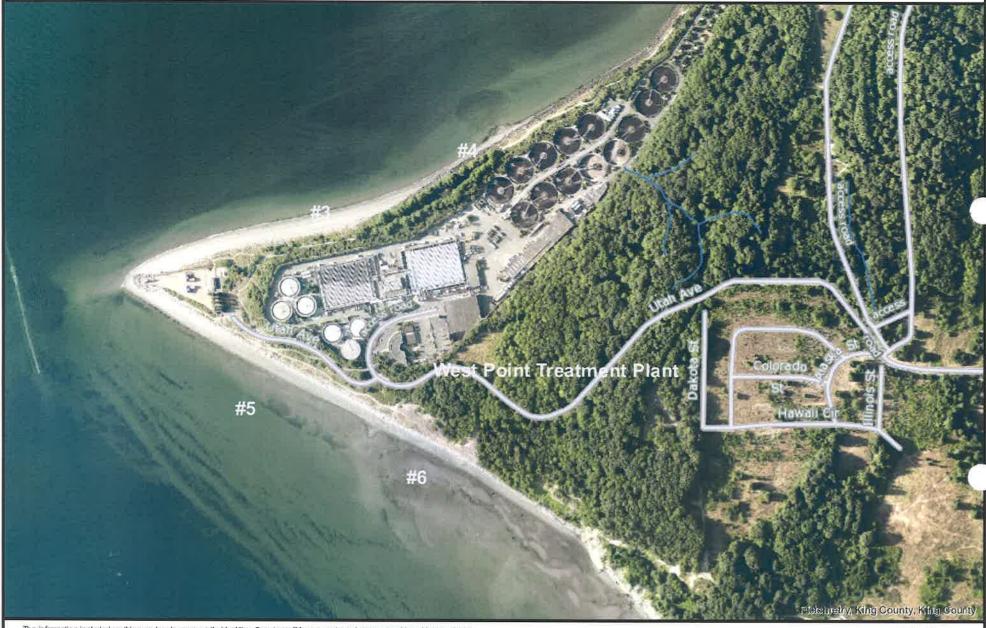
Date: 7/24/2019

Notes:



King County

West Point EBO Sample Sites



The information included on this map has been compiled by King County staff from a variety of sources and is subject to change without notice. King County makes no representations or warranties, express or implied, as to accuracy, completeness, timeliness, or rights to the use of such information. This document is not intended for use as a survey product. King County shall not be liable for any general, special, indirect, incidental, or consequential damages including, but not limited to, lost revenues or lost profits resulting from the use or misuse of the information contained on this map. Any sale of this map or information on this map is prohibited except by written permission of King County.

Date: 7/24/2019

Notes:



