KING CONSERVATION DISTRICT

Managing Wildfire Risk for

Our Western Washington Farms



Today's Outline

- King Conservation District Wildfire Services
- Fire behavior
- Defensible Space
- Evacuation Plan w



Lytton BC 2021 Wildfire



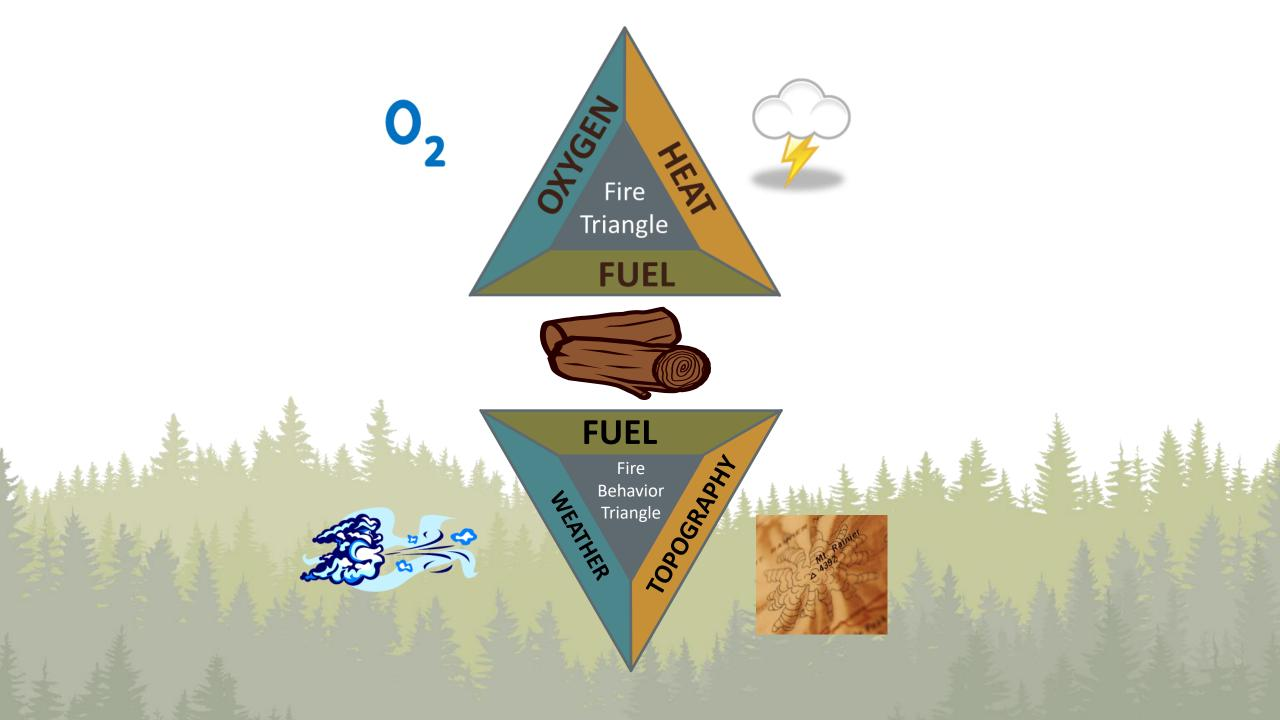
Before April 1, 2021

After July 1, 2021

Fires Human-caused Western WA














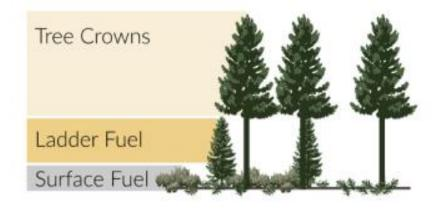




BEFORE FUEL REDUCTION


Forest before fuel reduction

Surface and ladder fuels are present.



Higher intensity fire

Fire spreads from forest surface through ladder fuels to tree crowns.



Higher severity fire

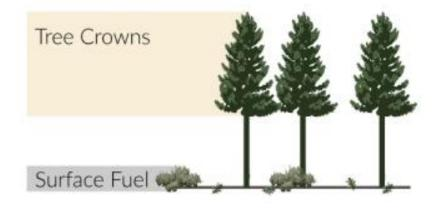
Fire spreads through tree crowns and forest is more damaged by fire.



AFTER FUEL REDUCTION


Forest after fuel reduction

Surface and ladder fuels are reduced.



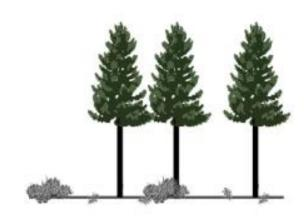
Lower intensity fire

Fire less likely to rise to tree crowns.



Lower severity fire

Forest is less damaged by fire.



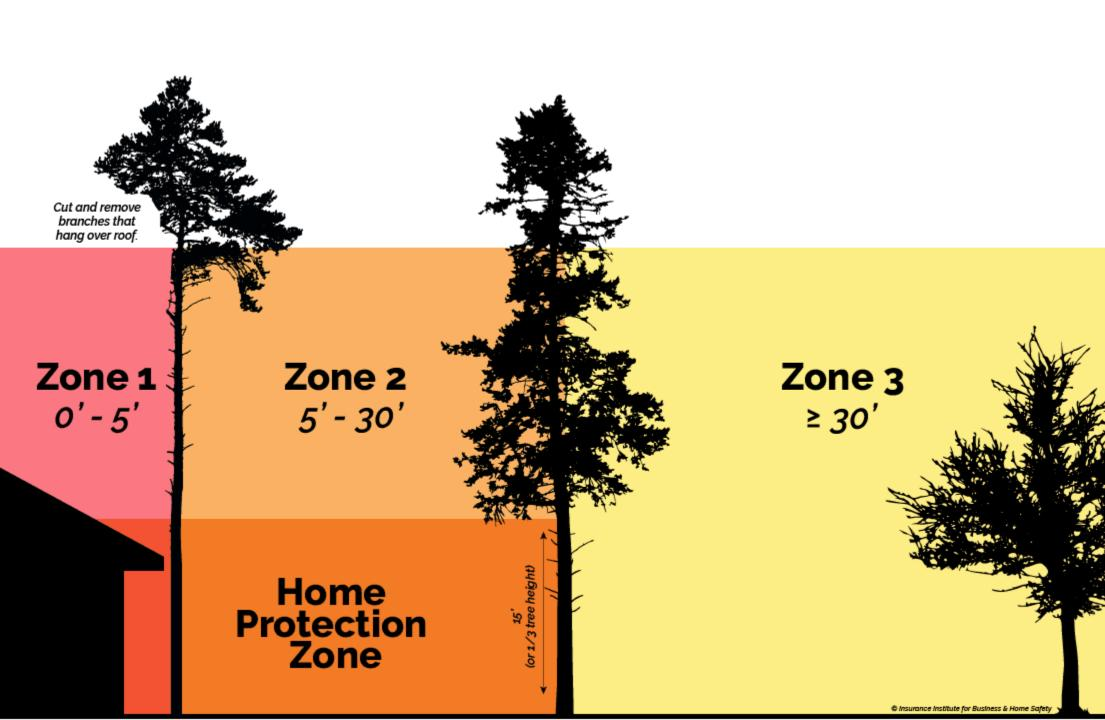




Wildfire Defensible Space Home Ignition Zones (HIZ)

- Zone 1: The Immediate Zone
 (0-5 feet)
 High Maintenance High Impact
- Zone 2: Intermediate Zone
 (5-30 feet)
 High Maintenance High Impact
- Zone 3: Extended Zone (30-100 feet)
 Low Maintenance












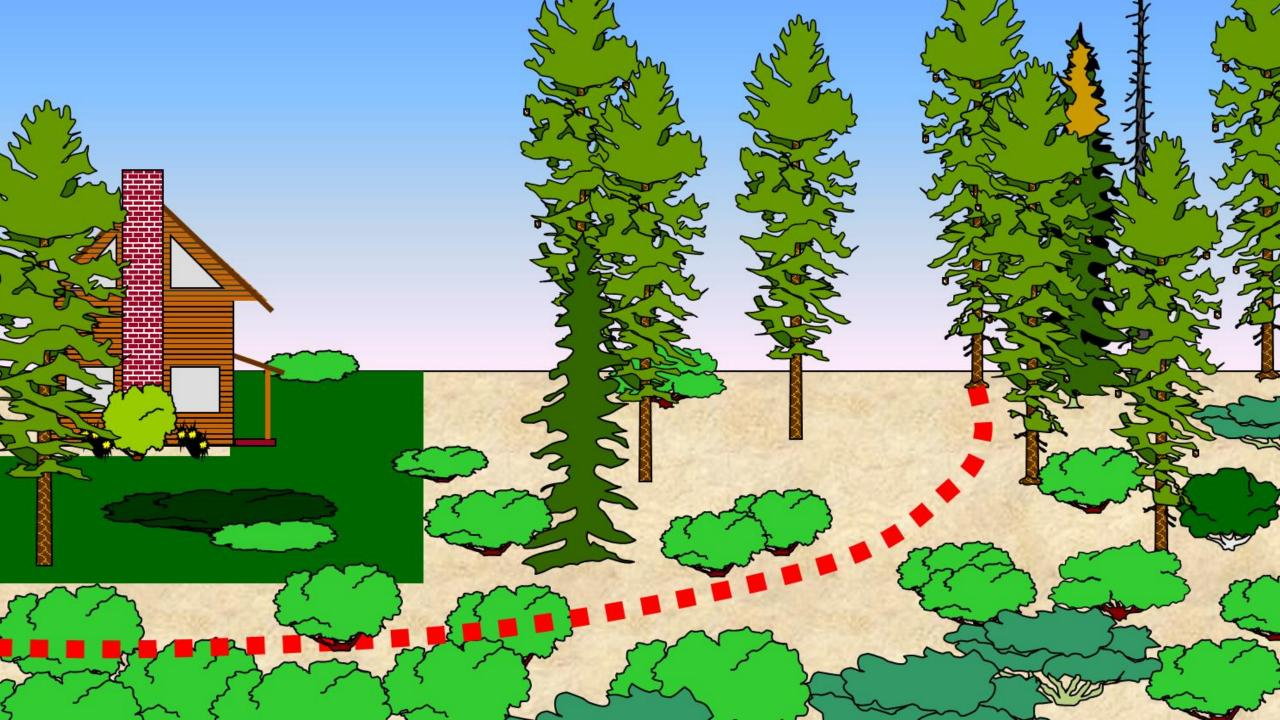












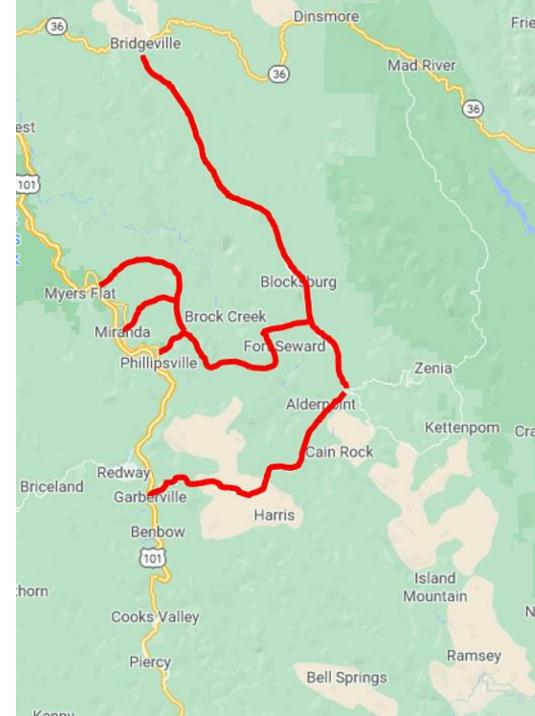


Emergency Evacuation Plan





















Thank You

Matthew Axe, Wildfire and Forest Resiliency Coordinator

425-773-5060 or matthew.axe@kingcd.org



